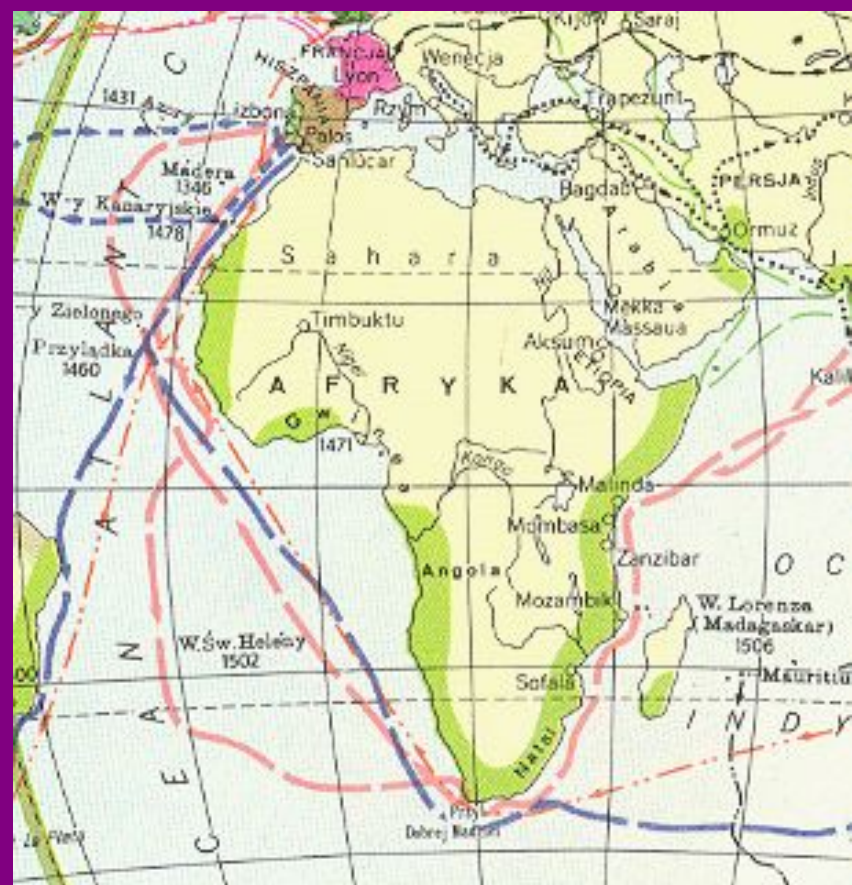
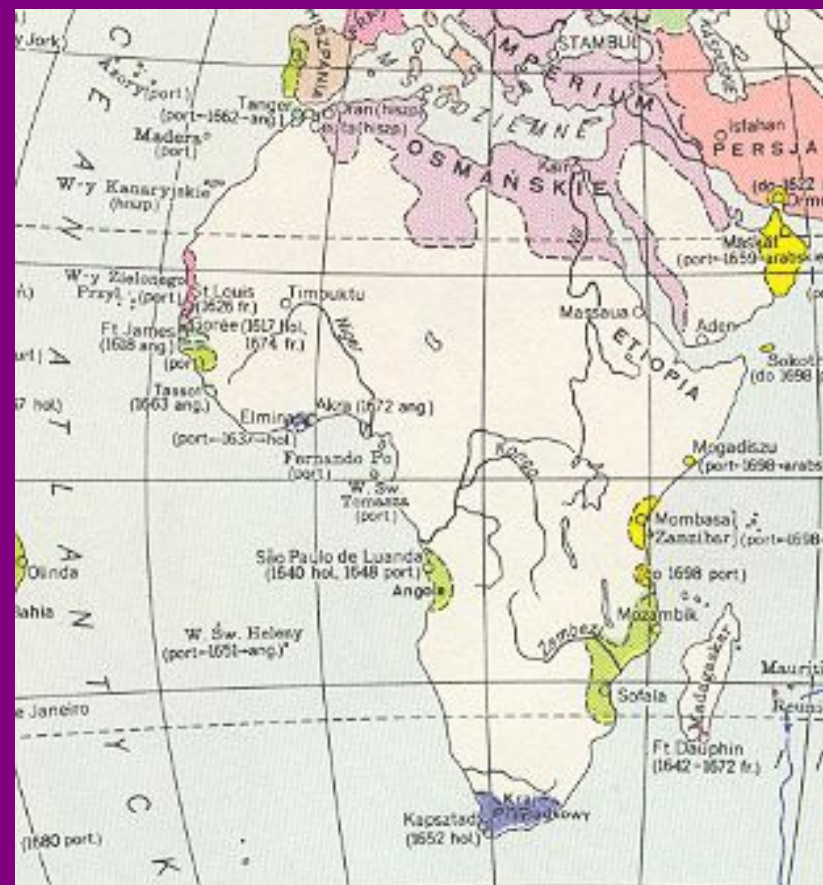
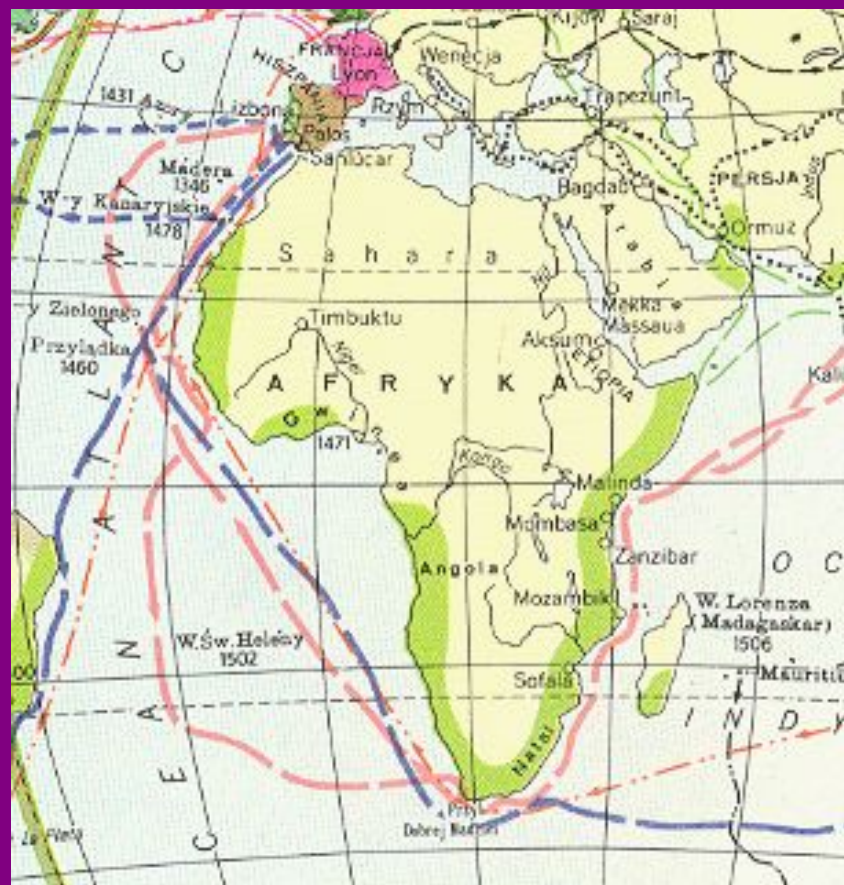
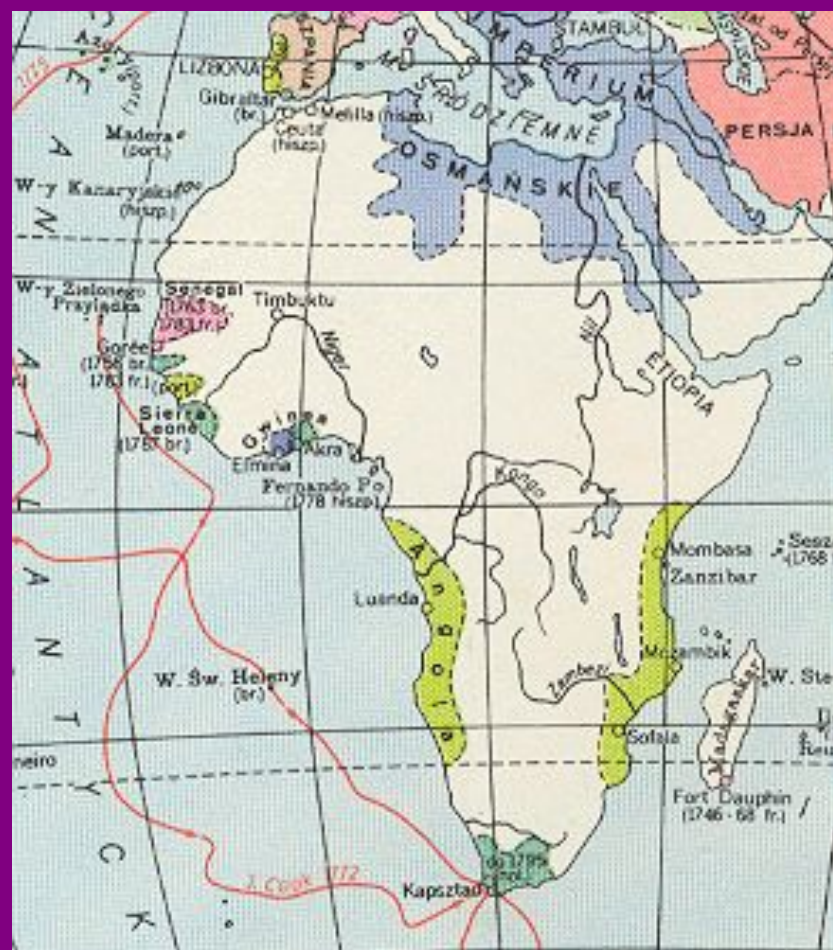


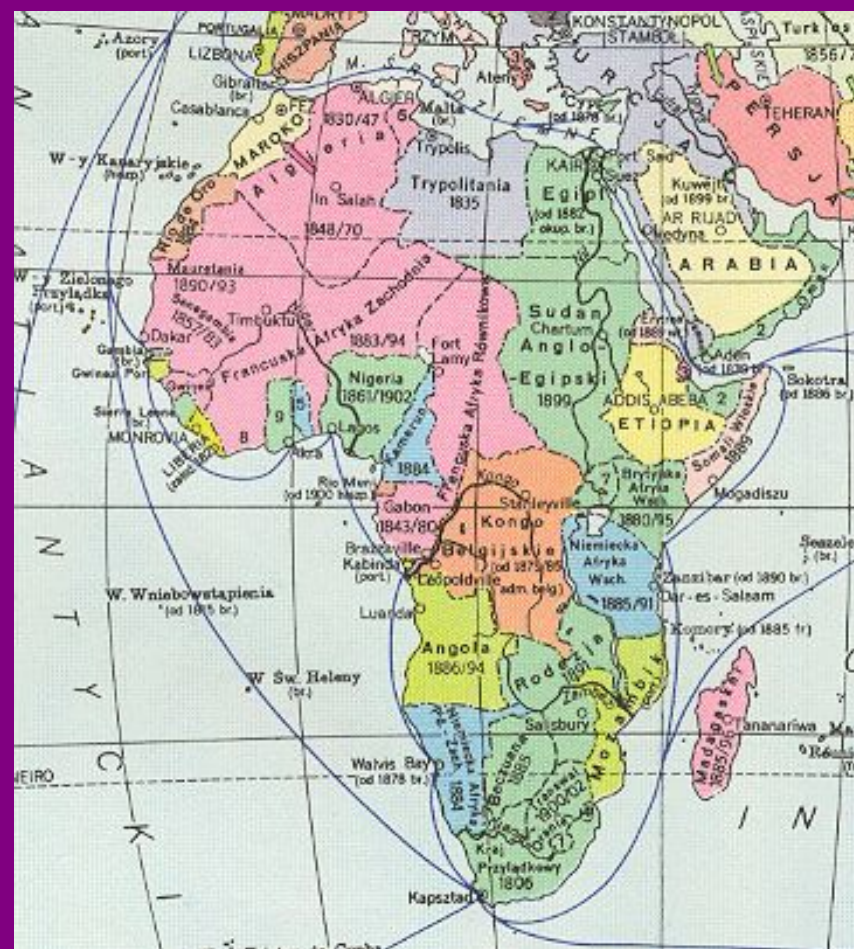
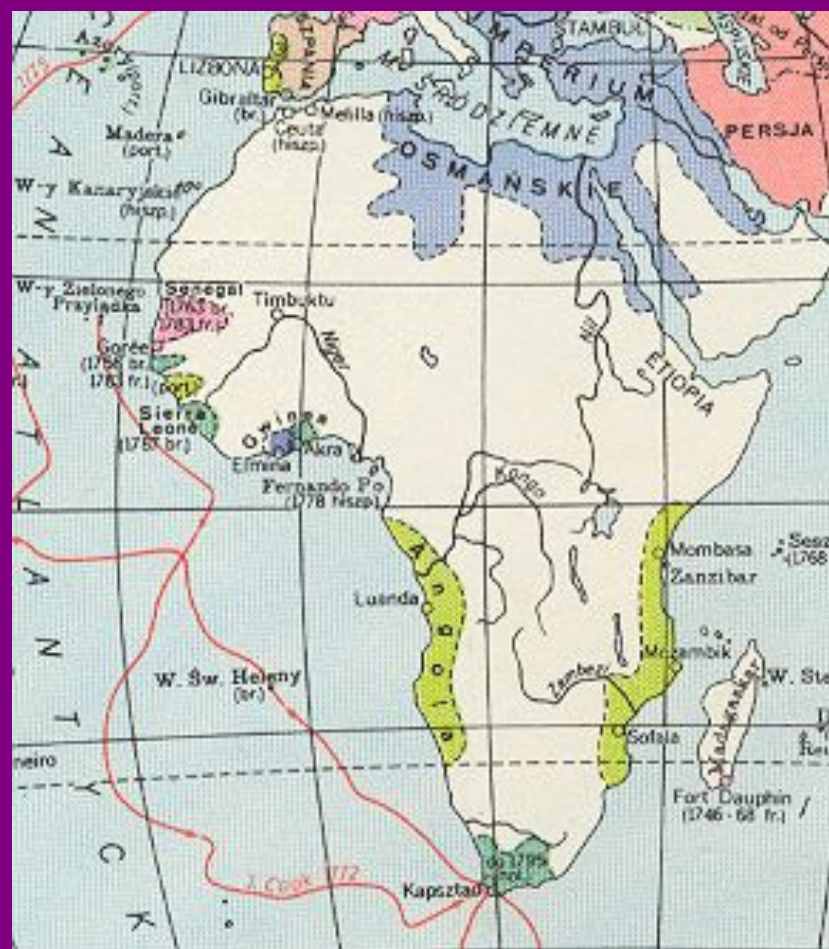
# Changes on political map of Africa





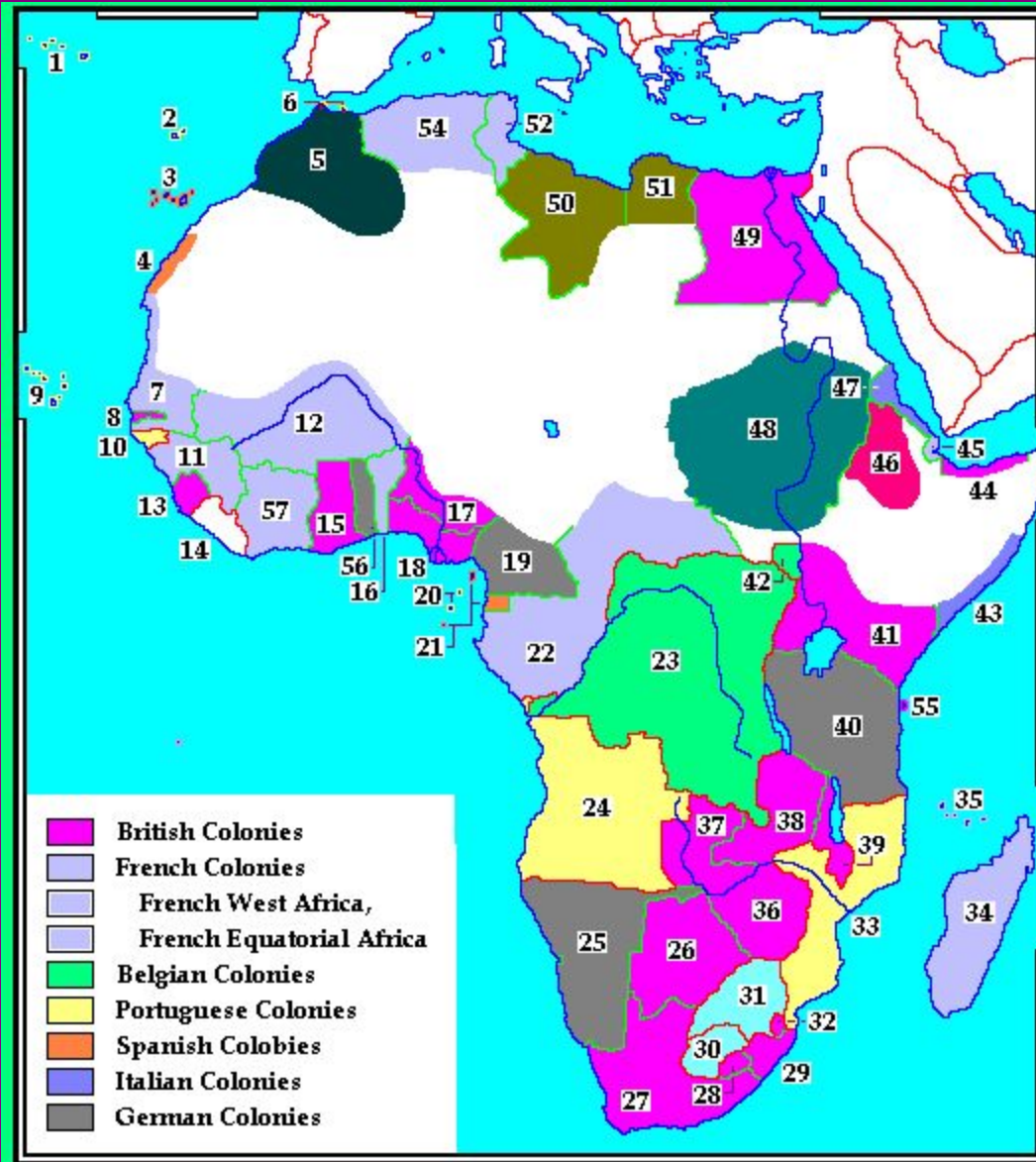




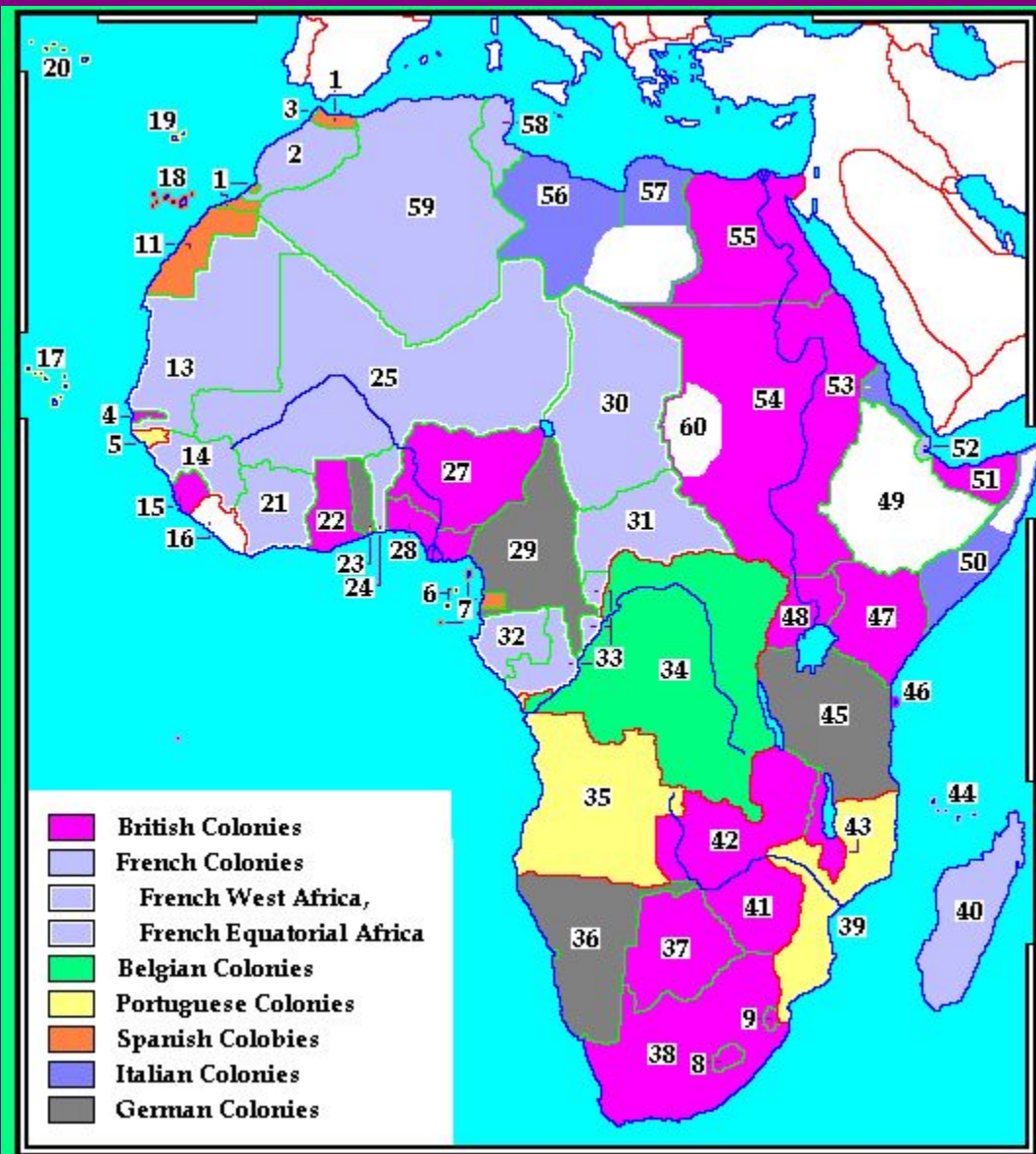




## Africa in 1898 - political



- |                          |                               |
|--------------------------|-------------------------------|
| 1 Açores                 | 30 Orange Free State          |
| 2 Madeira                | 31 Z.A.R. (Transvaal)         |
| 3 Canary Islands         | 32 Swaziland                  |
| 4 Rio del Oro            | 33 Moçambique                 |
| 5 Morocco                | 34 Madagascar                 |
| 6 Ceuta, Melilla         | 35 Comoros                    |
| 7 Senegal                | 36 Southern Rhodesia          |
| 8 Gambia                 | 37 NW Rhodesia                |
| 9 Cape Verde             | 38 NE Rhodesia                |
| 10 Port. Guinea          | 39 Br. Central Africa         |
| 11 Guinea                | 40 German East Africa         |
| 12 Upper Senegal & Niger | 41 Br. East Africa and Uganda |
| 13 Sierra Leone          | 42 La do Enclave              |
| 14 Liberia               | 43 Bena dir                   |
| 15 Gold Coast            | 44 Somaliland                 |
| 16 Dahomey               | 45 Djibouti                   |
| 17 Northern Nigeria      | 46 Ethiopia                   |
| 18 Lagos, Oil Rivers     | 47 Eritrea                    |
| 19 Cameroon              | 48 Mahdiyya Sudan             |
| 20 Sao Tome & Pr.        | 49 Egypt                      |
| 21 Spanish Guinea        | 50 Tripolitania               |
| 22 Fr. Congo             | 51 Barka (Cyrenaica)          |
| 23 Congo Free State      | 52 Tunisia                    |
| 24 Angola                | 54 Algeria                    |
| 25 Southwest Africa      | 55 Zanzibar                   |
| 26 Bechuanaland          | 56 Togo                       |
| 27 Cape Colony           | 57 Cote d'Ivoire              |
| 28 Basutoland            |                               |
| 29 Natal                 |                               |



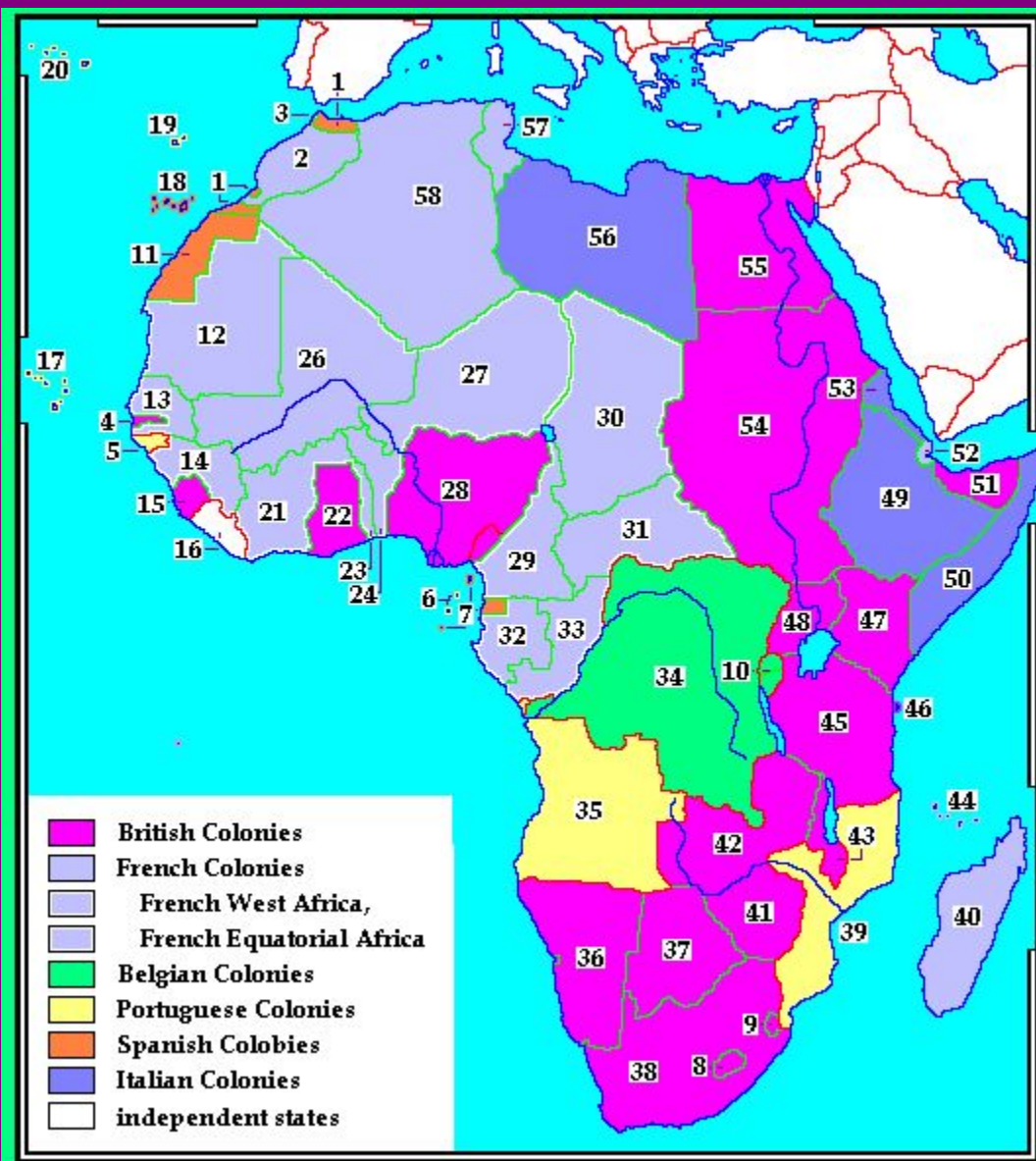
## Africa in 1913 - political

- |                          |                        |
|--------------------------|------------------------|
| 1 Spanish Morocco        | 31 Oubangi-Chari       |
| 2 French Morocco         | 32 Gabon               |
| 3 Tanger (Tangiers)      | 33 French Congo        |
| 4 Gambia                 | 34 Belgian Congo       |
| 5 Port. Guinea           | 35 Angola              |
| 6 Sao Tome & Pr.         | 36 South West Africa   |
| 7 Spanish Guinea         | 37 Bechuanaland        |
| 8 Basutoland             | 38 South Africa        |
| 9 Swaziland              | 39 Moçambique          |
| 11 Spanish Sahara        | 40 Madagascar          |
| 13 Senegal               | 41 Southern Rhodesia   |
| 14 Guinea                | 42 Northern Rhodesia   |
| 15 Sierra Leone          | 43 Nyasaland           |
| 16 Liberia               | 44 Comoros             |
| 17 Cape Verde            | 45 German East Africa  |
| 18 Canary Islands        | 46 Zanzibar            |
| 19 Madeira               | 47 British East Africa |
| 20 Açores                | 48 Uganda              |
| 21 Cote d'Ivoire         | 49 Ethiopia            |
| 22 Gold Coast            | 50 Somalia             |
| 23 Togo                  | 51 Somaliland          |
| 24 Dahomey               | 52 Djibouti            |
| 25 Upper Senegal & Niger | 53 Eritrea             |
| 27 Northern Nigeria      | 54 Sudan               |
| 28 Southern Nigeria      | 55 Egypt               |
| 29 Cameroon              | 56 Tripolitania        |
| 30 Chad                  | 57 Cyrenaica           |
|                          | 58 Tunisia             |
|                          | 59 Algeria             |
|                          | 60 Darfur              |



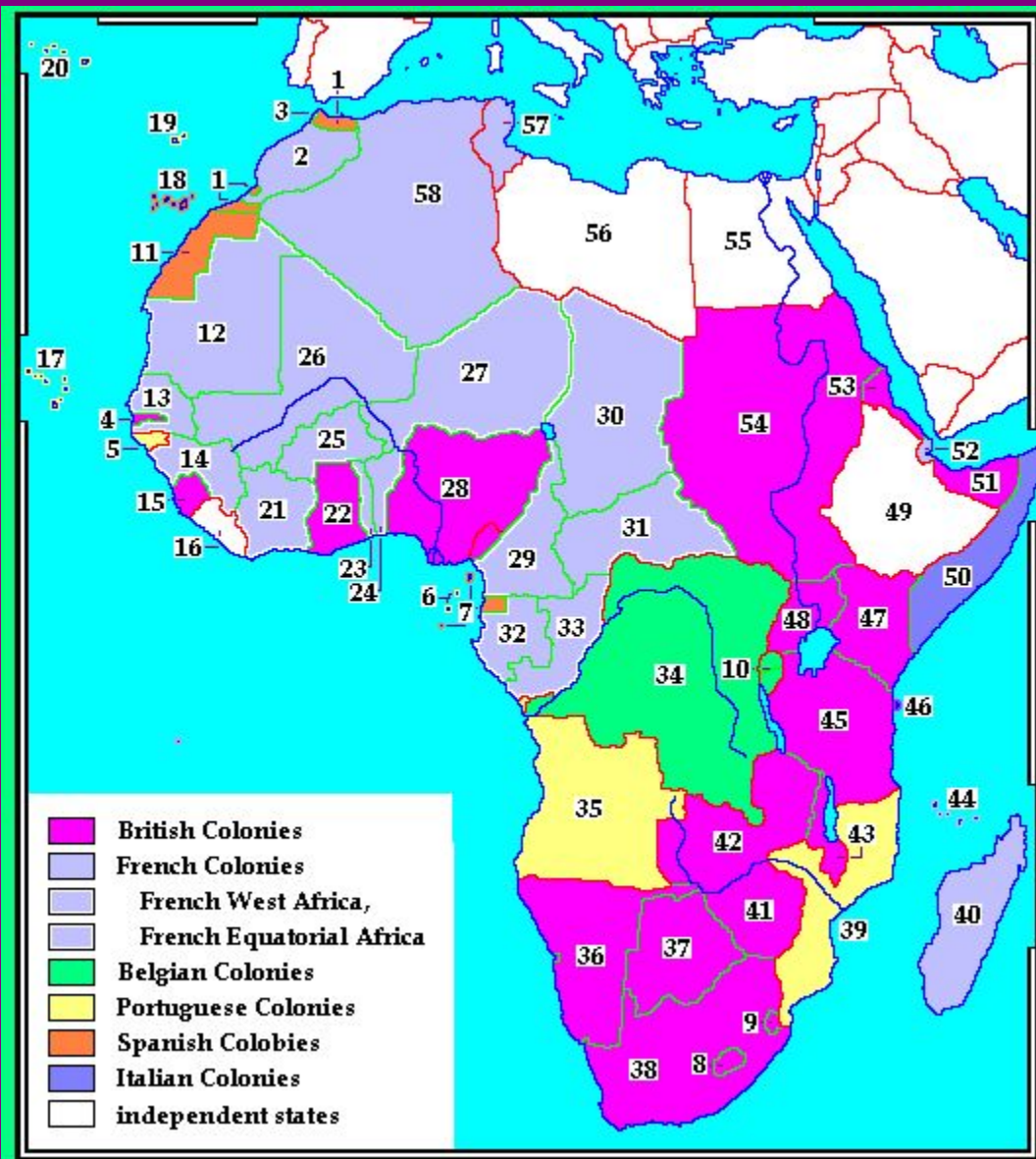






## Africa in 1936 - political

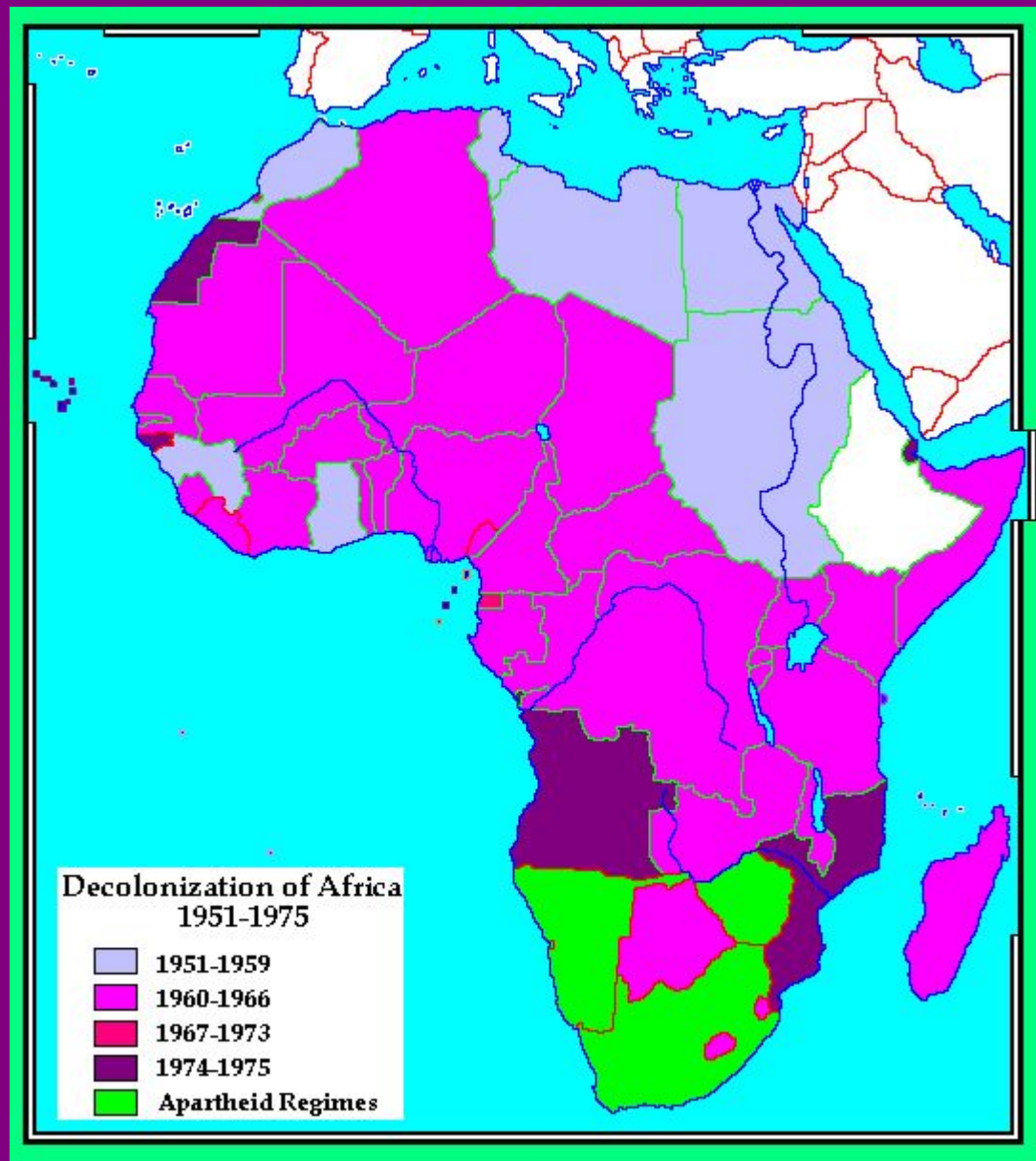
- |                     |                      |
|---------------------|----------------------|
| 1 Spanish Morocco   | 31 Oubangi-Chari     |
| 2 French Morocco    | 32 Gabon             |
| 3 Tanger (Tangiers) | 33 French Congo      |
| 4 Gambia            | 34 Belgian Congo     |
| 5 Port. Guinea      | 35 Angola            |
| 6 Sao Tome & Pr.    | 36 South West Africa |
| 7 Spanish Guinea    | 37 Bechuanaland      |
| 8 Basutoland        | 38 South Africa      |
| 9 Swaziland         | 39 Moçambique        |
| 10 Ruanda-Urundi    | 40 Madagascar        |
| 11 Spanish Sahara   | 41 Southern Rhodesia |
| 12 Mauritania       | 42 Northern Rhodesia |
| 13 Senegal          | 43 Nyasaland         |
| 14 Guinea           | 44 Comoros           |
| 15 Sierra Leone     | 45 Tanganyika        |
| 16 Liberia          | 46 Zanzibar          |
| 17 Cape Verde       | 47 Kenya             |
| 18 Canary Islands   | 48 Uganda            |
| 19 Madeira          | 49 Ethiopia          |
| 20 Açores           | 50 Somalia           |
| 21 Cote d'Ivoire    | 51 Somaliland        |
| 22 Gold Coast       | 52 Djibouti          |
| 23 Togo             | 53 Eritrea           |
| 24 Dahomey          | 54 Sudan             |
| 26 French Sudan     | 55 Egypt             |
| 27 Niger            | 56 Libya             |
| 28 Nigeria          | 57 Tunisia           |
| 29 Cameroon         | 58 Algeria           |
| 30 Chad             |                      |



## Africa in 1955 - political

- |                     |                      |
|---------------------|----------------------|
| 1 Spanish Morocco   | 31 Oubangi-Chari     |
| 2 French Morocco    | 32 Gabon             |
| 3 Tanger (Tangiers) | 33 French Congo      |
| 4 Gambia            | 34 Belgian Congo     |
| 5 Port. Guinea      | 35 Angola            |
| 6 Sao Tome & Pr.    | 36 South West Africa |
| 7 Spanish Guinea    | 37 Bechuanaland      |
| 8 Basutoland        | 38 South Africa      |
| 9 Swaziland         | 39 Moçambique        |
| 10 Ruanda-Urundi    | 40 Madagascar        |
| 11 Spanish Sahara   | 41 Southern Rhodesia |
| 12 Mauritania       | 42 Northern Rhodesia |
| 13 Senegal          | 43 Nyasaland         |
| 14 Guinea           | 44 Comoros           |
| 15 Sierra Leone     | 45 Tanganyika        |
| 16 Liberia          | 46 Zanzibar          |
| 17 Cape Verde       | 47 Kenya             |
| 18 Canary Islands   | 48 Uganda            |
| 19 Madeira          | 49 Ethiopia          |
| 20 Açores           | 50 Somalia           |
| 21 Cote d'Ivoire    | 51 Somaliland        |
| 22 Gold Coast       | 52 Djibouti          |
| 23 Togo             | 53 Eritrea           |
| 24 Dahomey          | 54 Sudan             |
| 25 Upper Volta      | 55 Egypt             |
| 26 French Sudan     | 56 Libya             |
| 27 Niger            | 57 Tunisia           |
| 28 Nigeria          | 58 Algeria           |
| 29 Cameroon         |                      |
| 30 Chad             |                      |



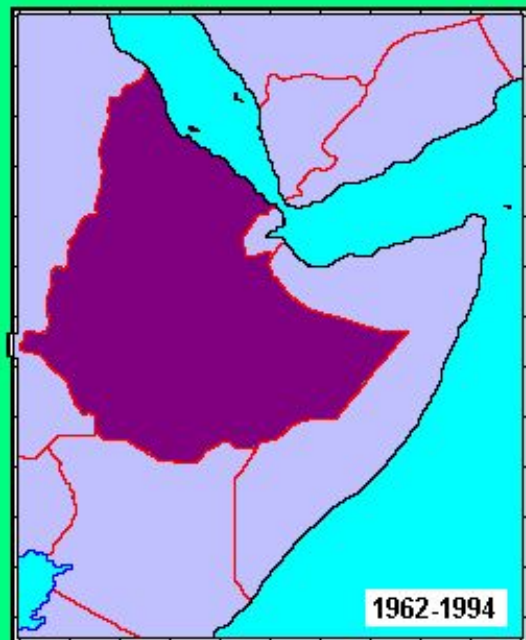
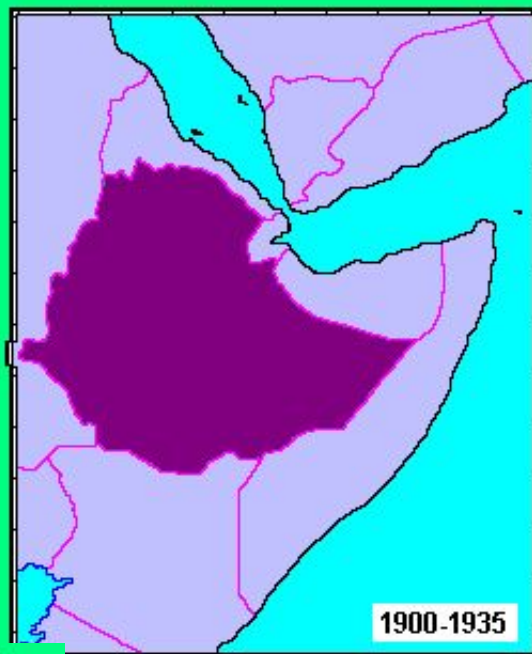
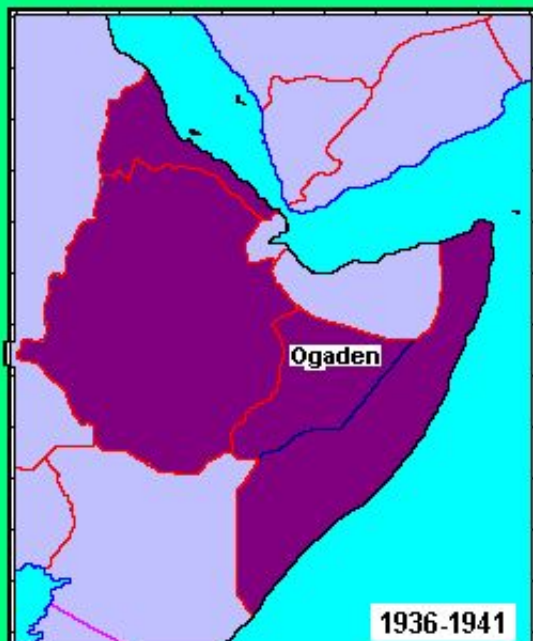
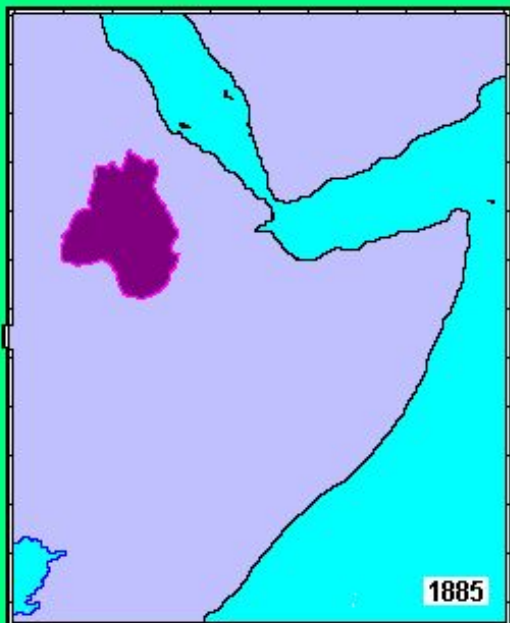






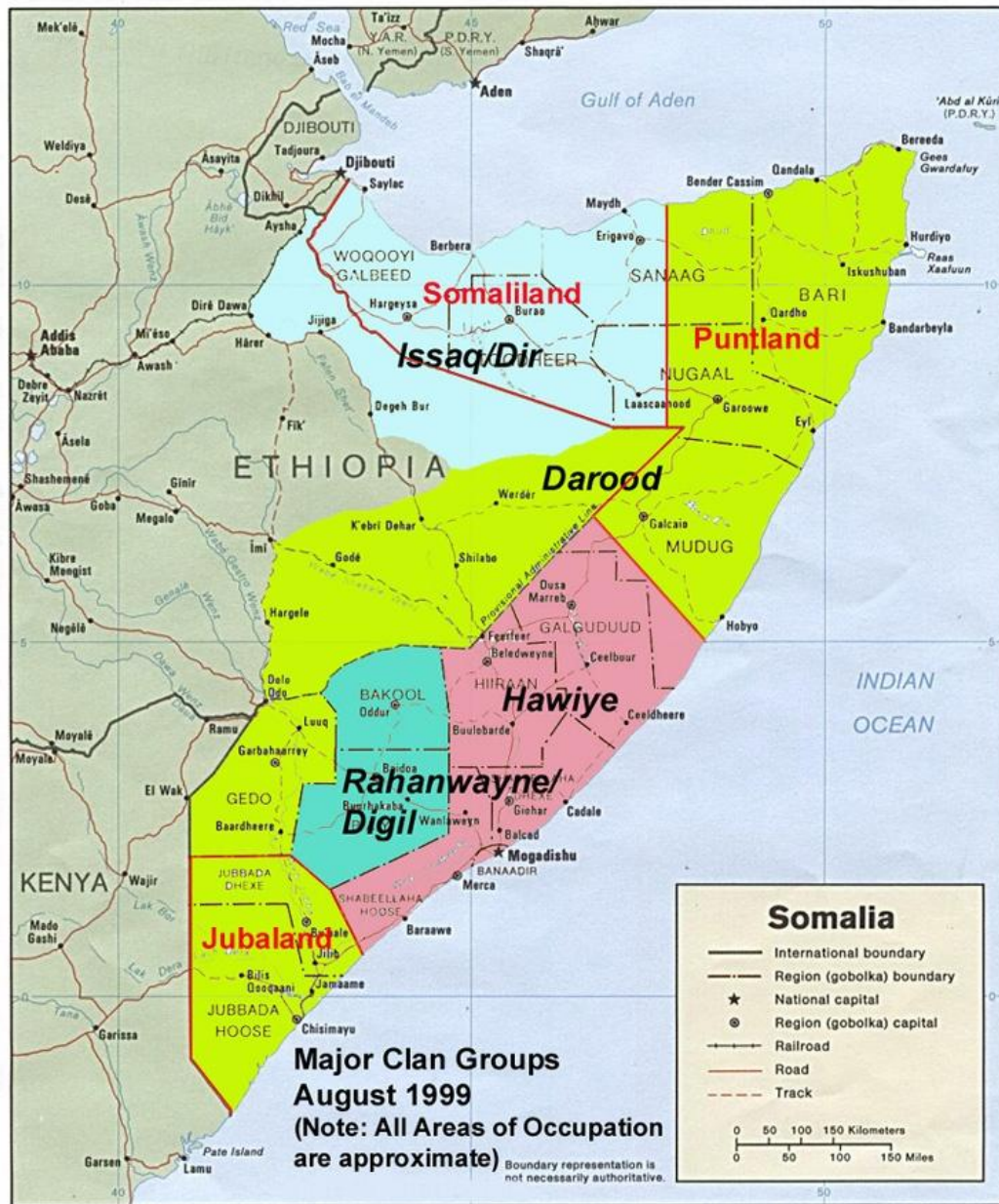
GENERAL LIBRARIES  
DEPOSITORY



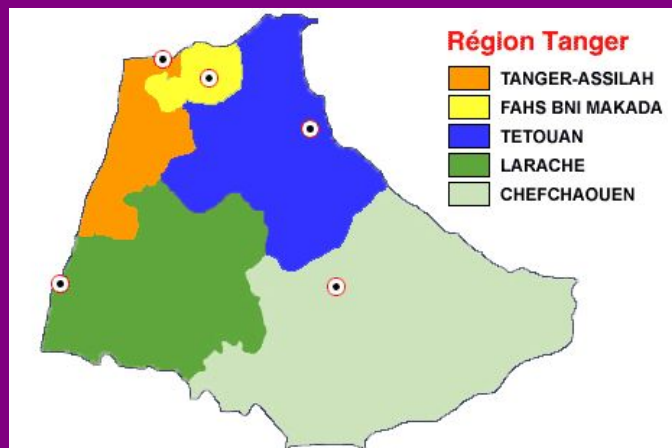








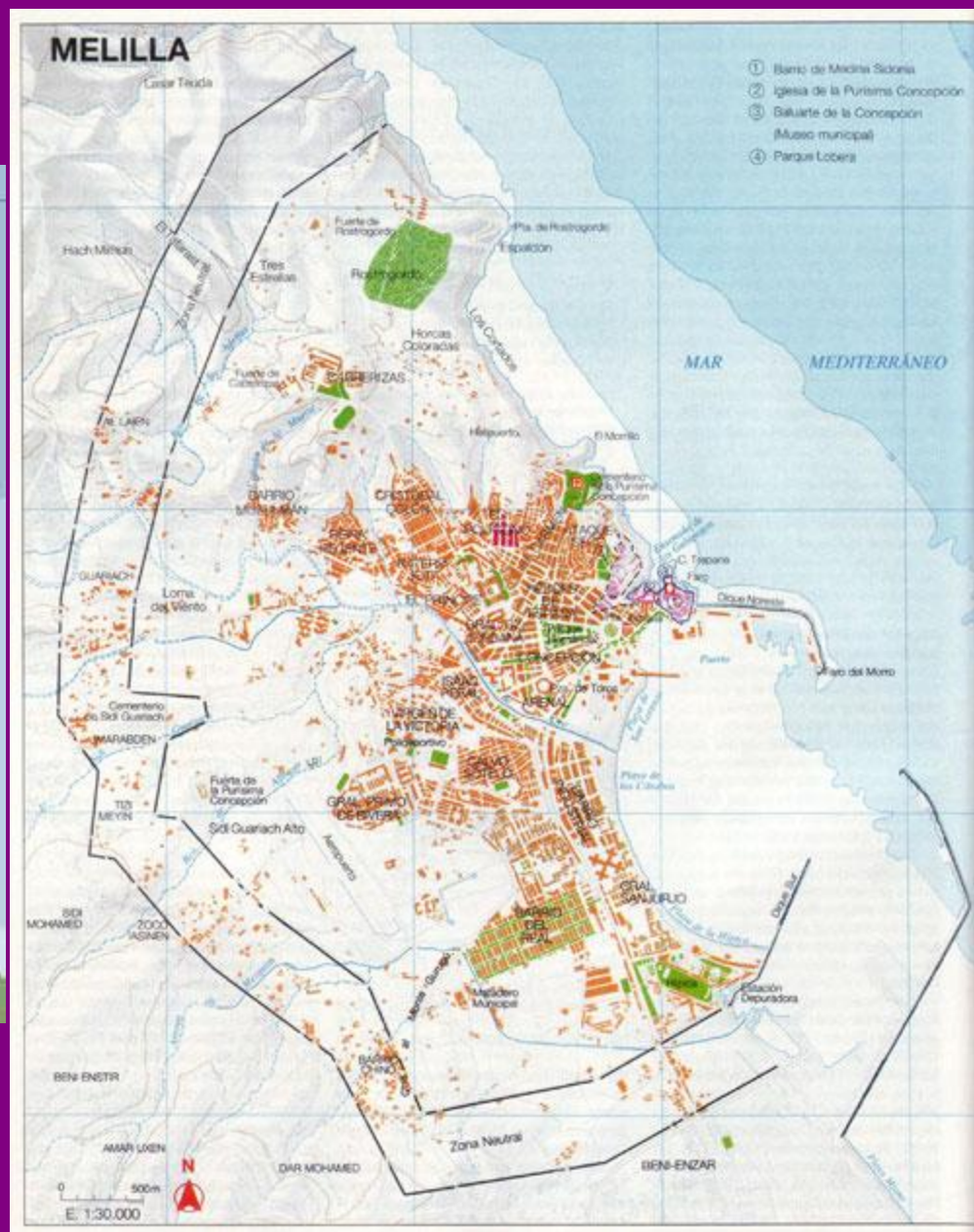




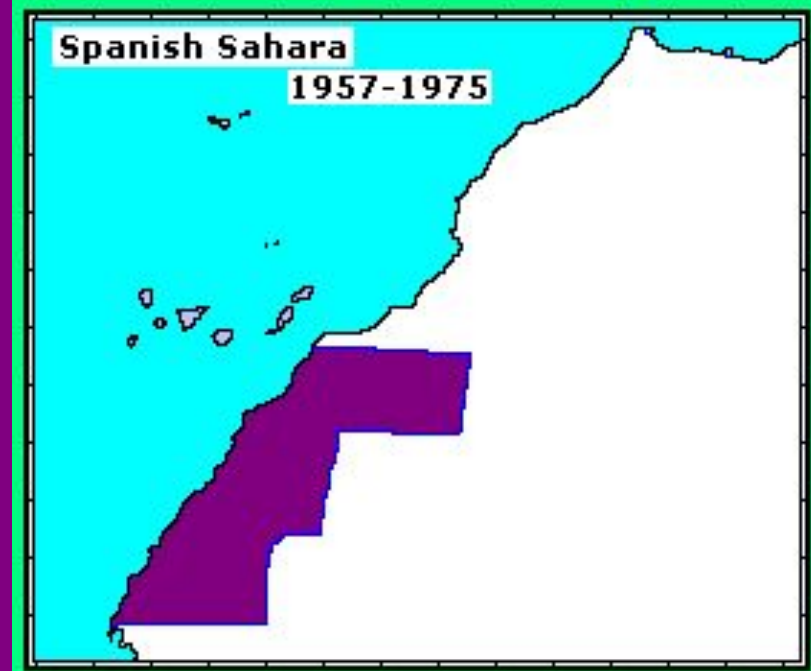
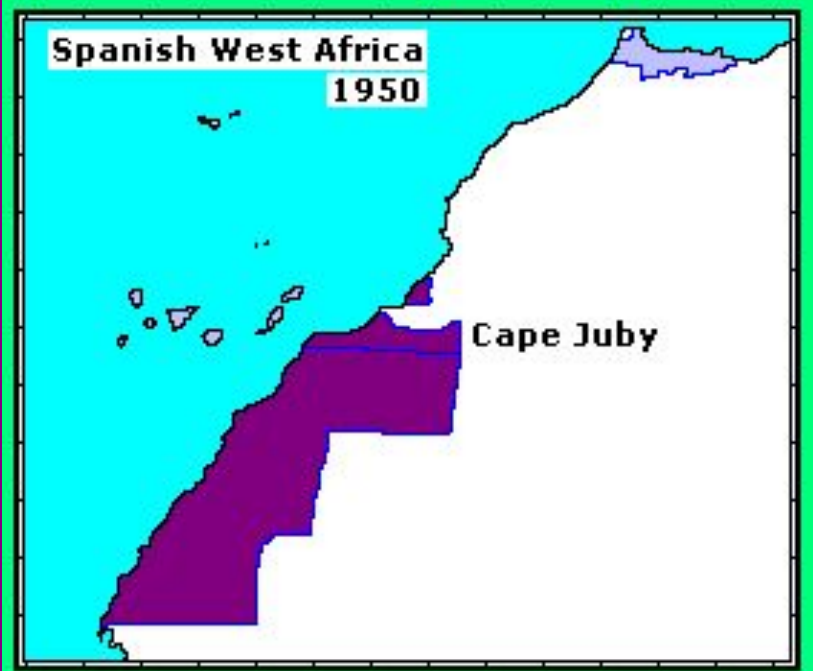
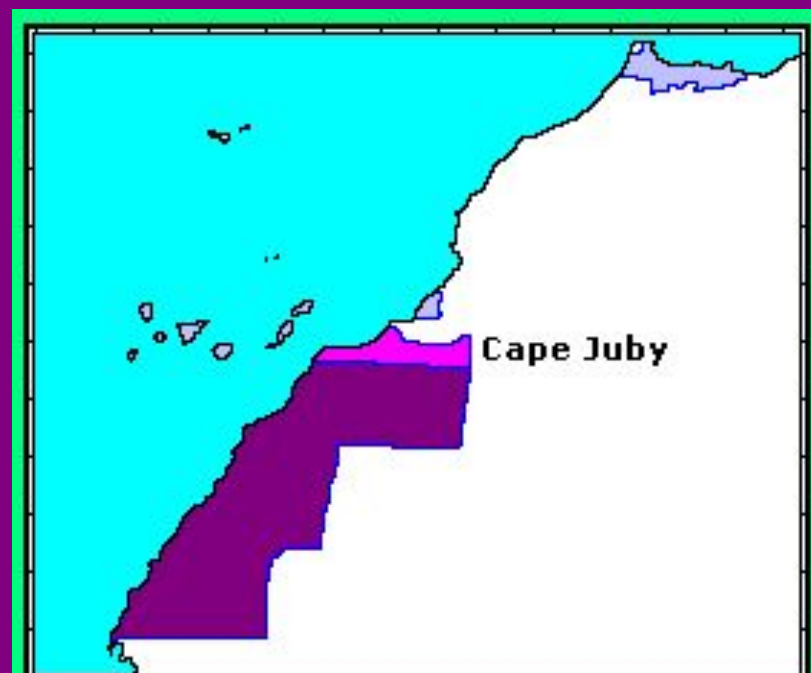
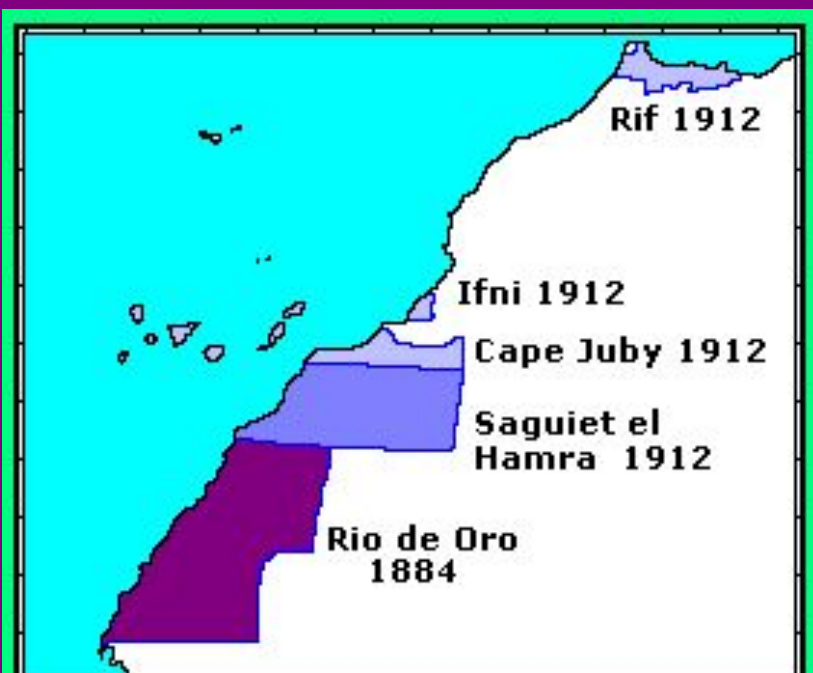








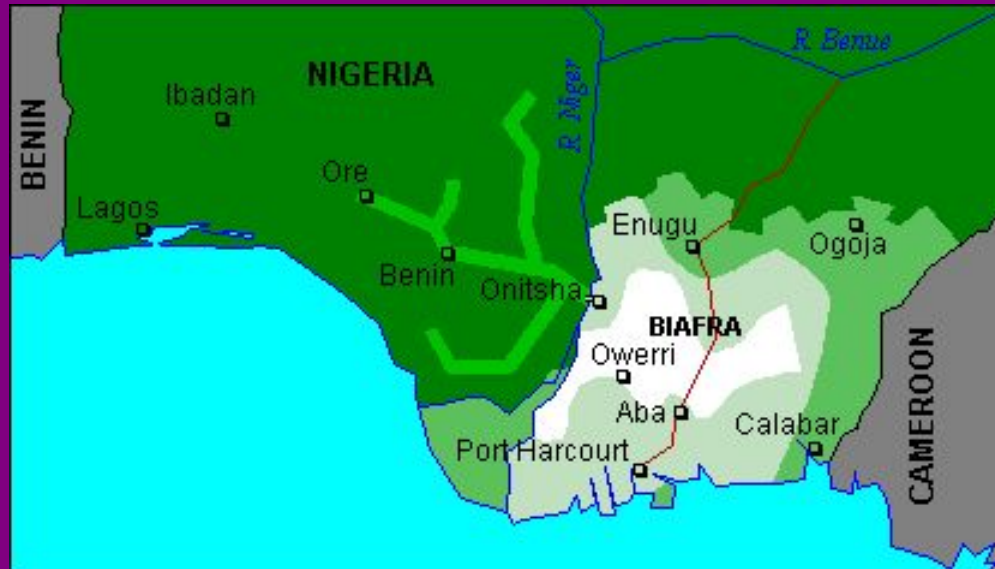


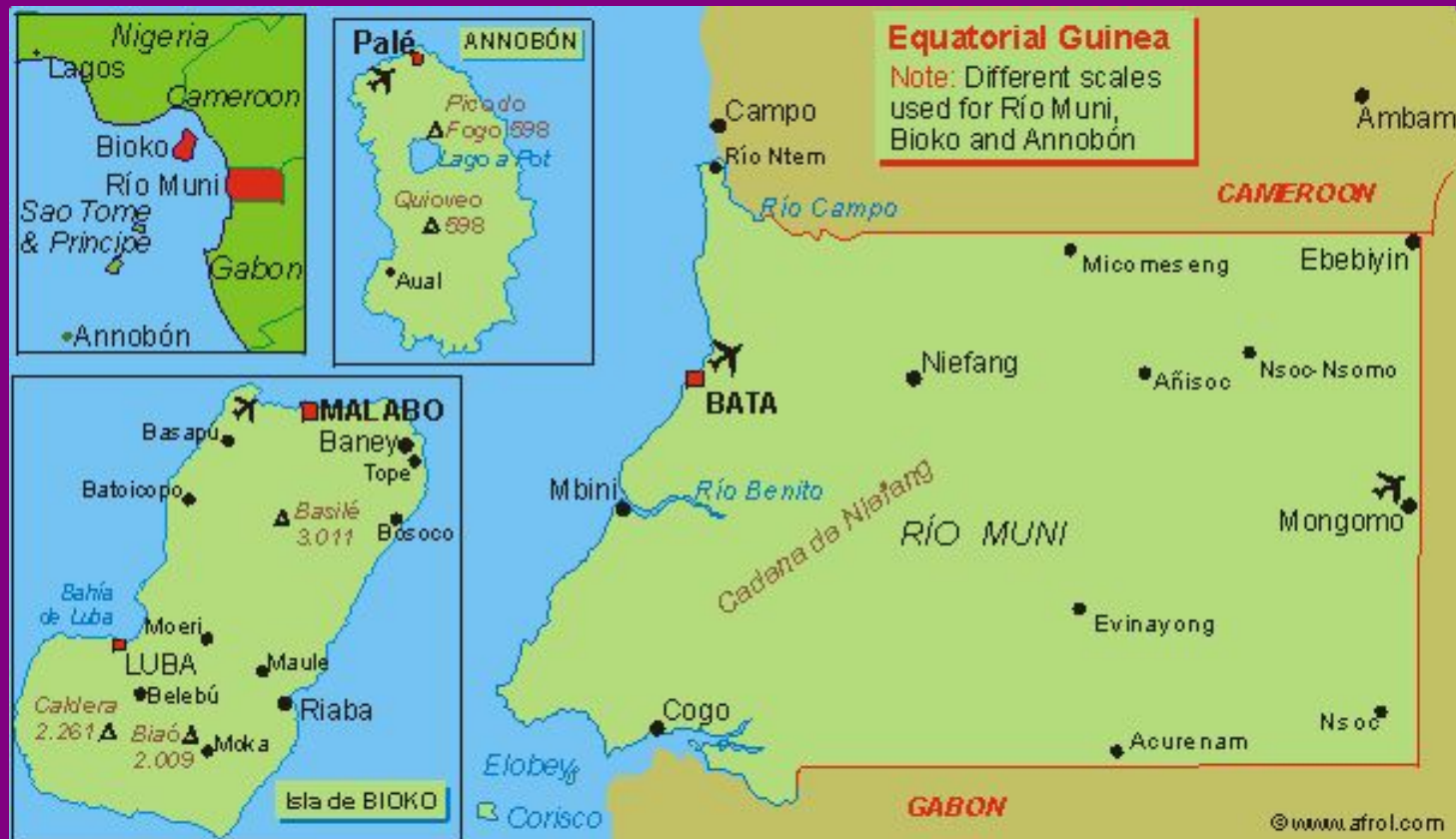






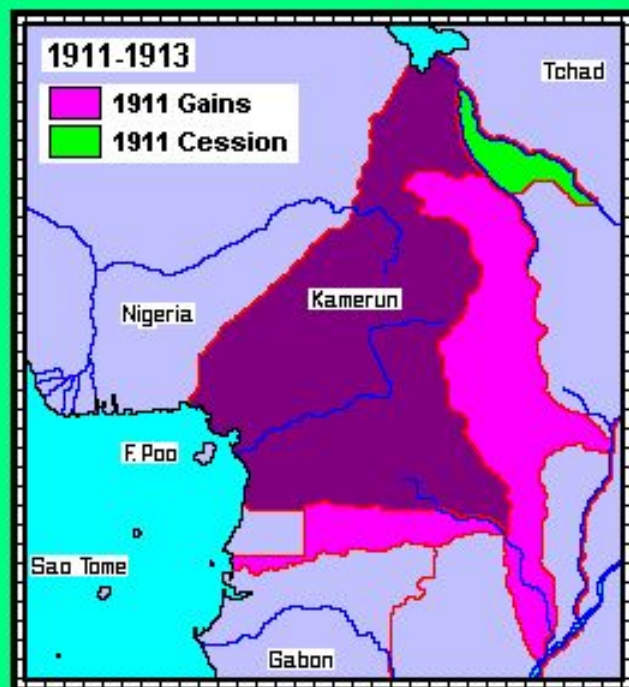
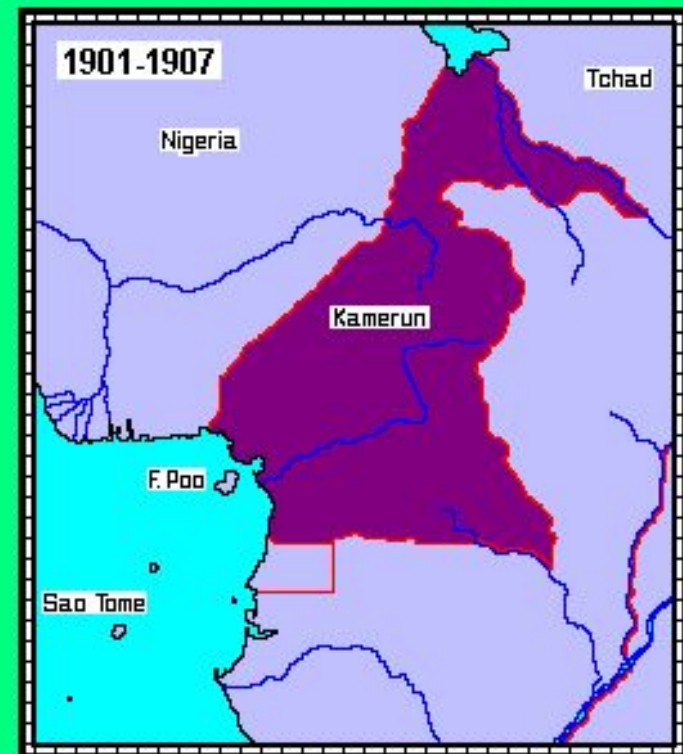
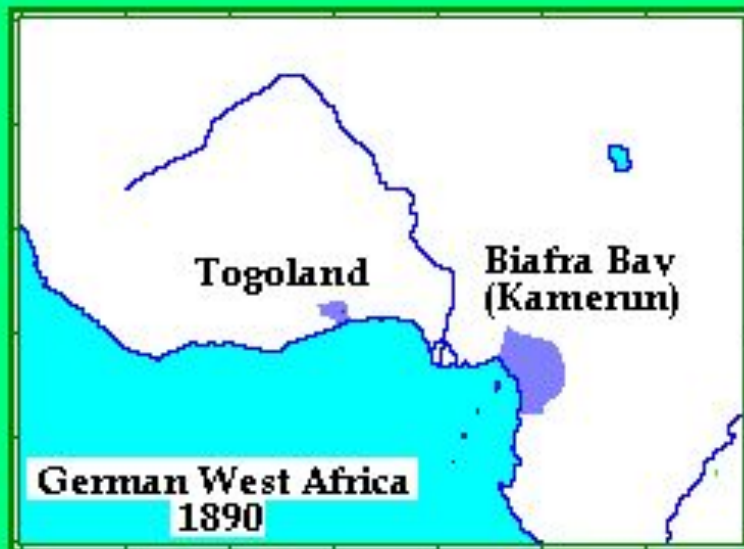


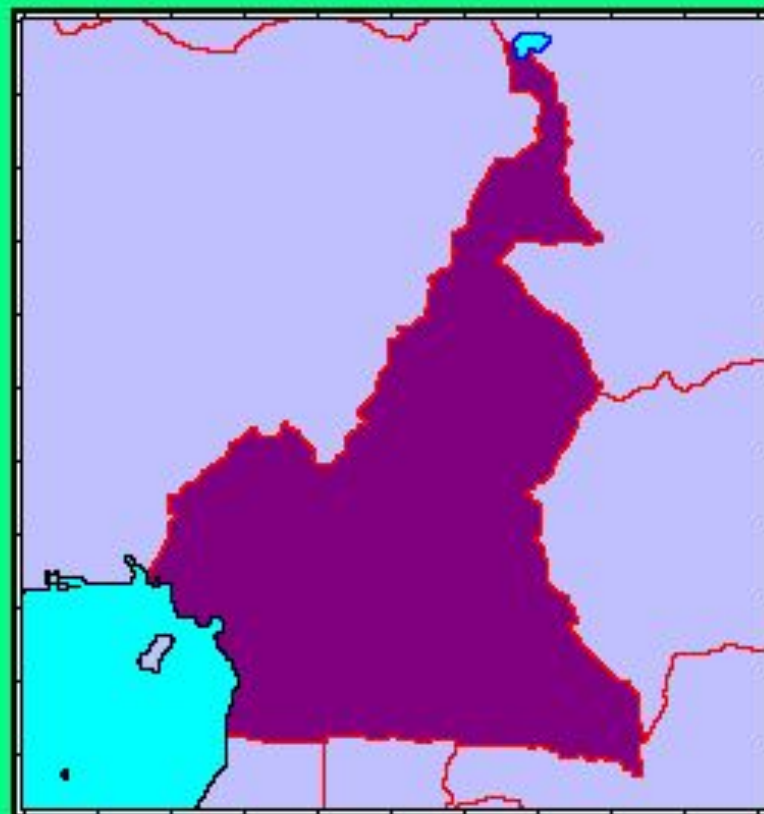
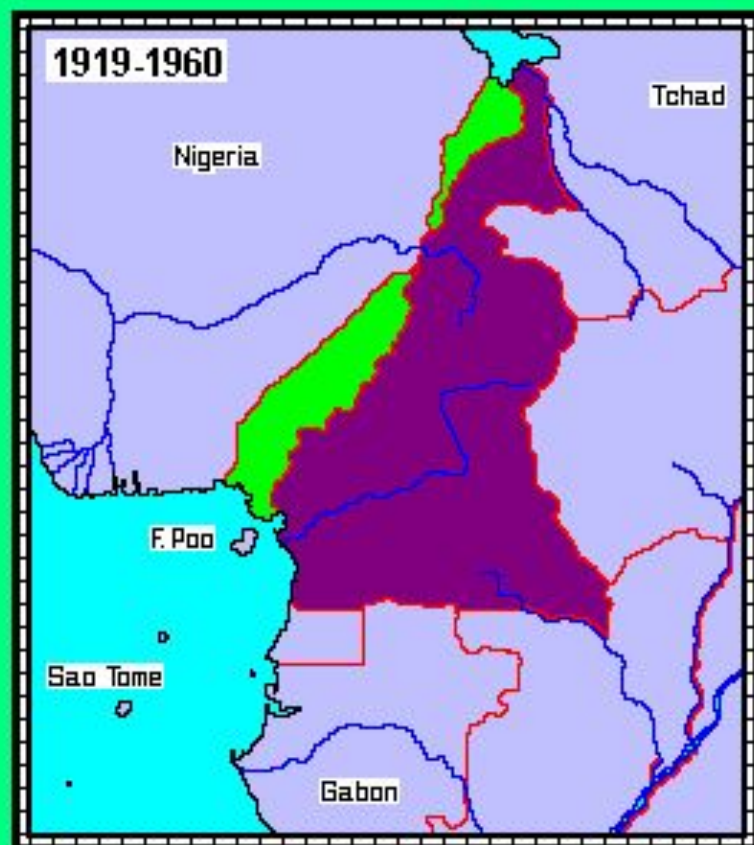




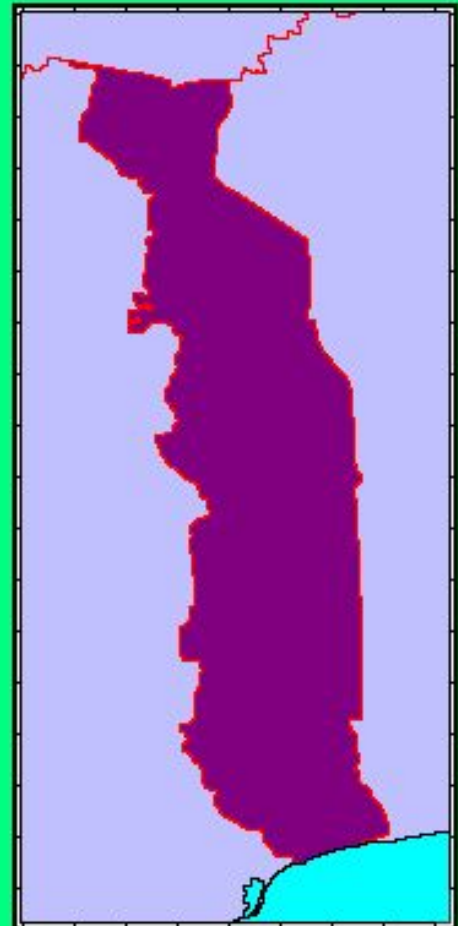
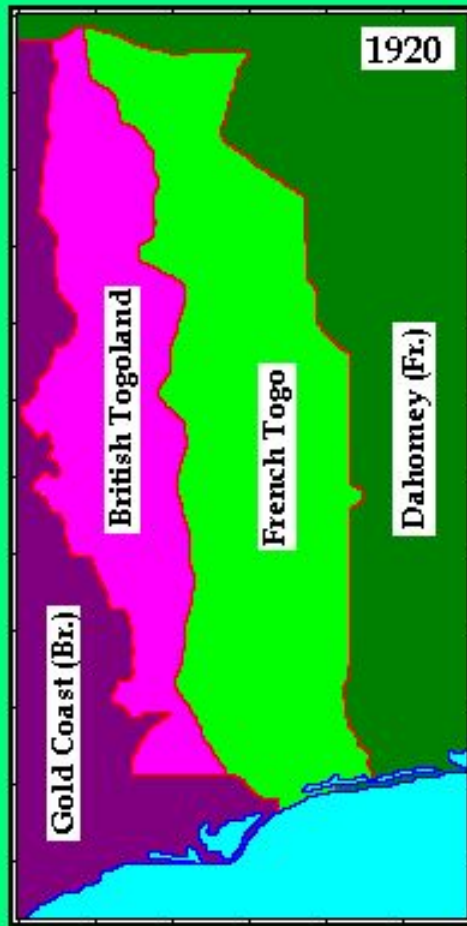
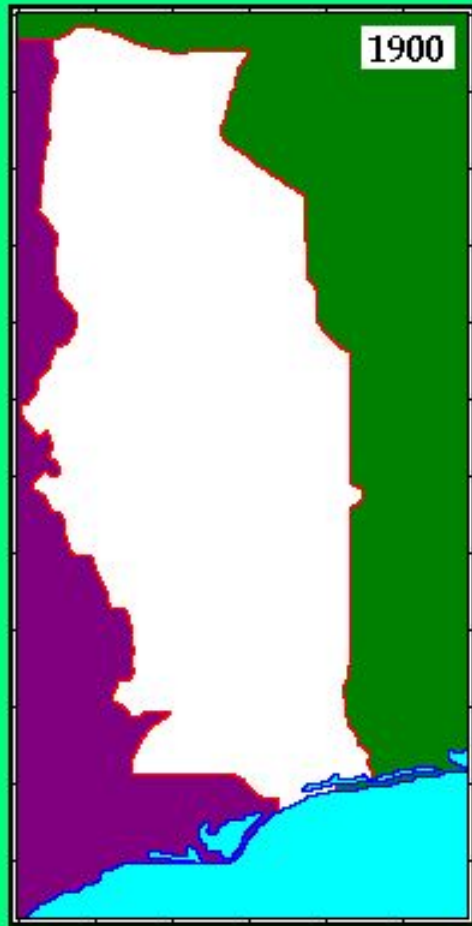


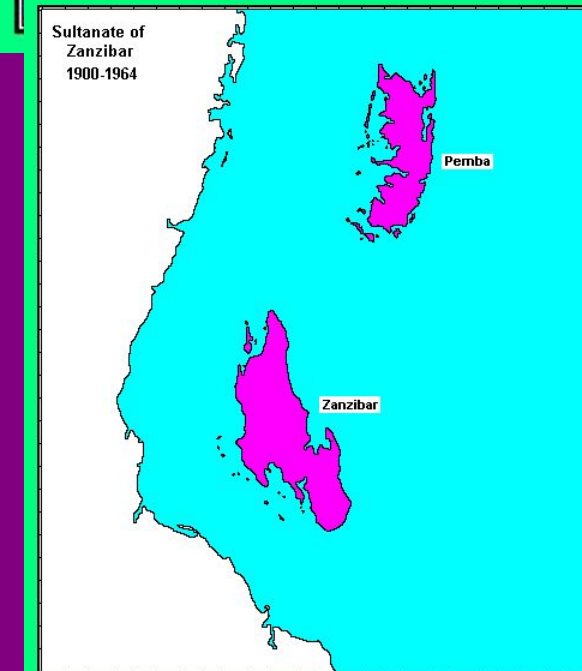






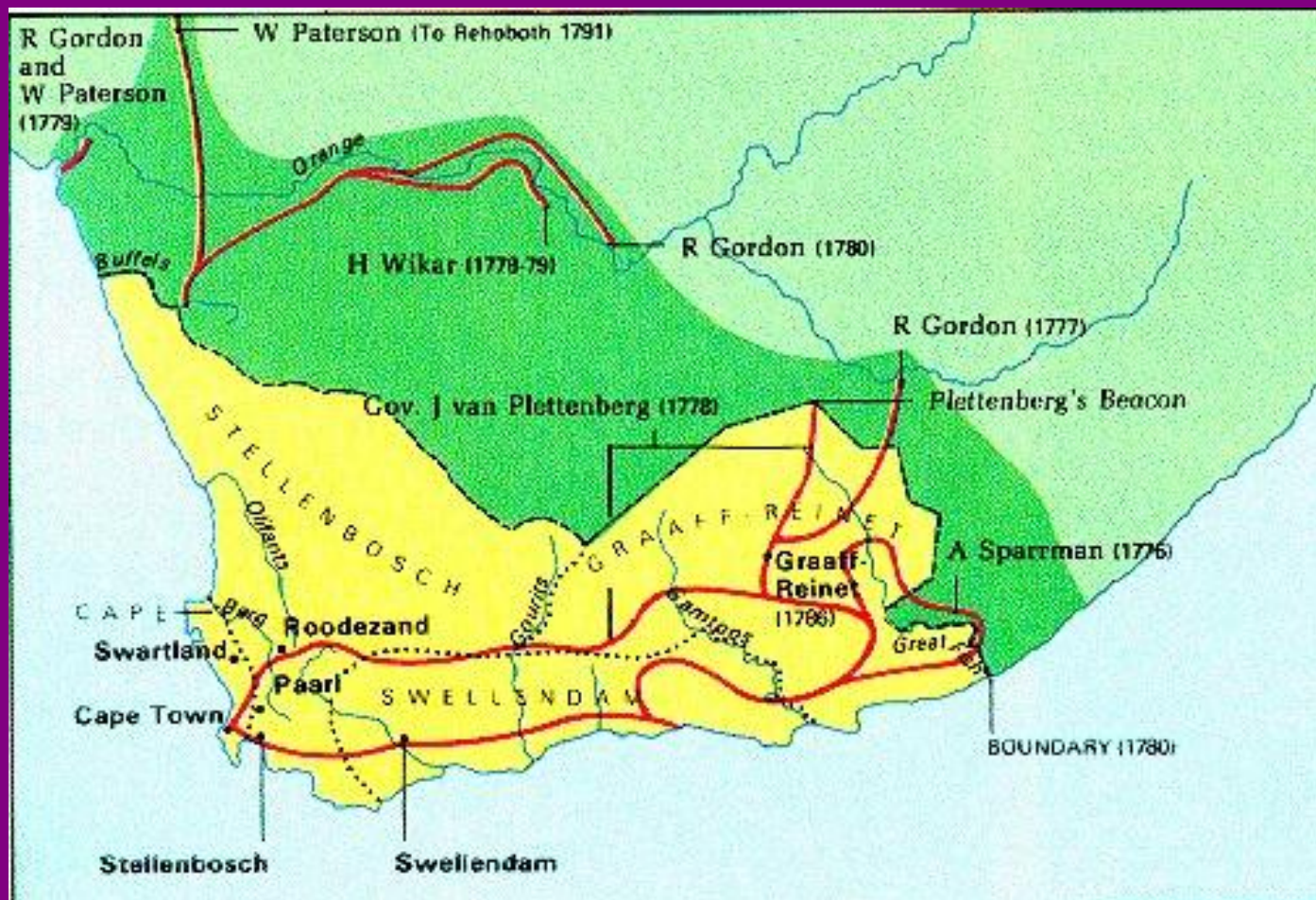




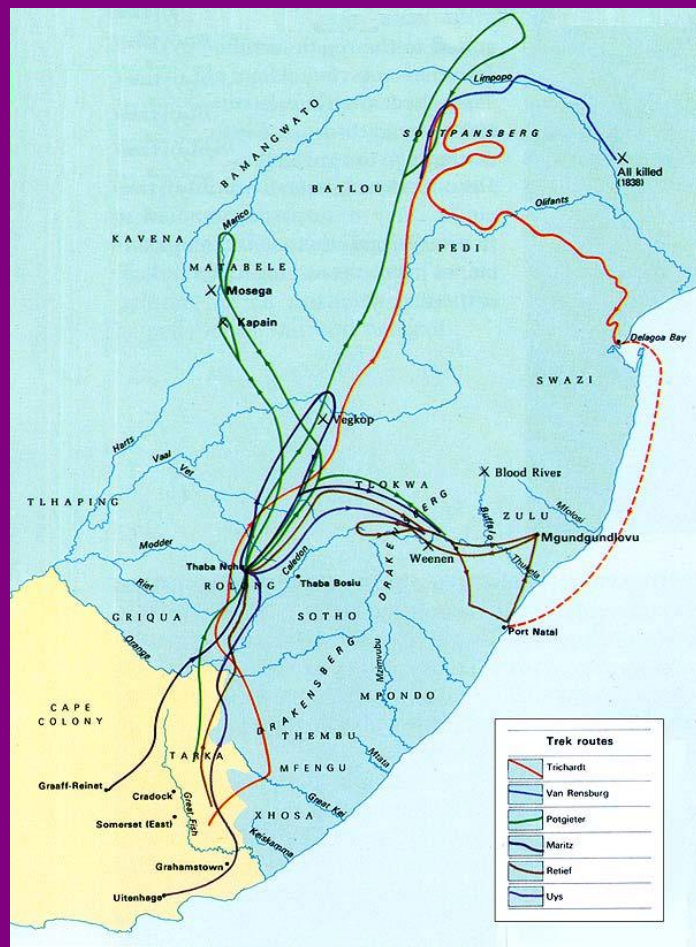








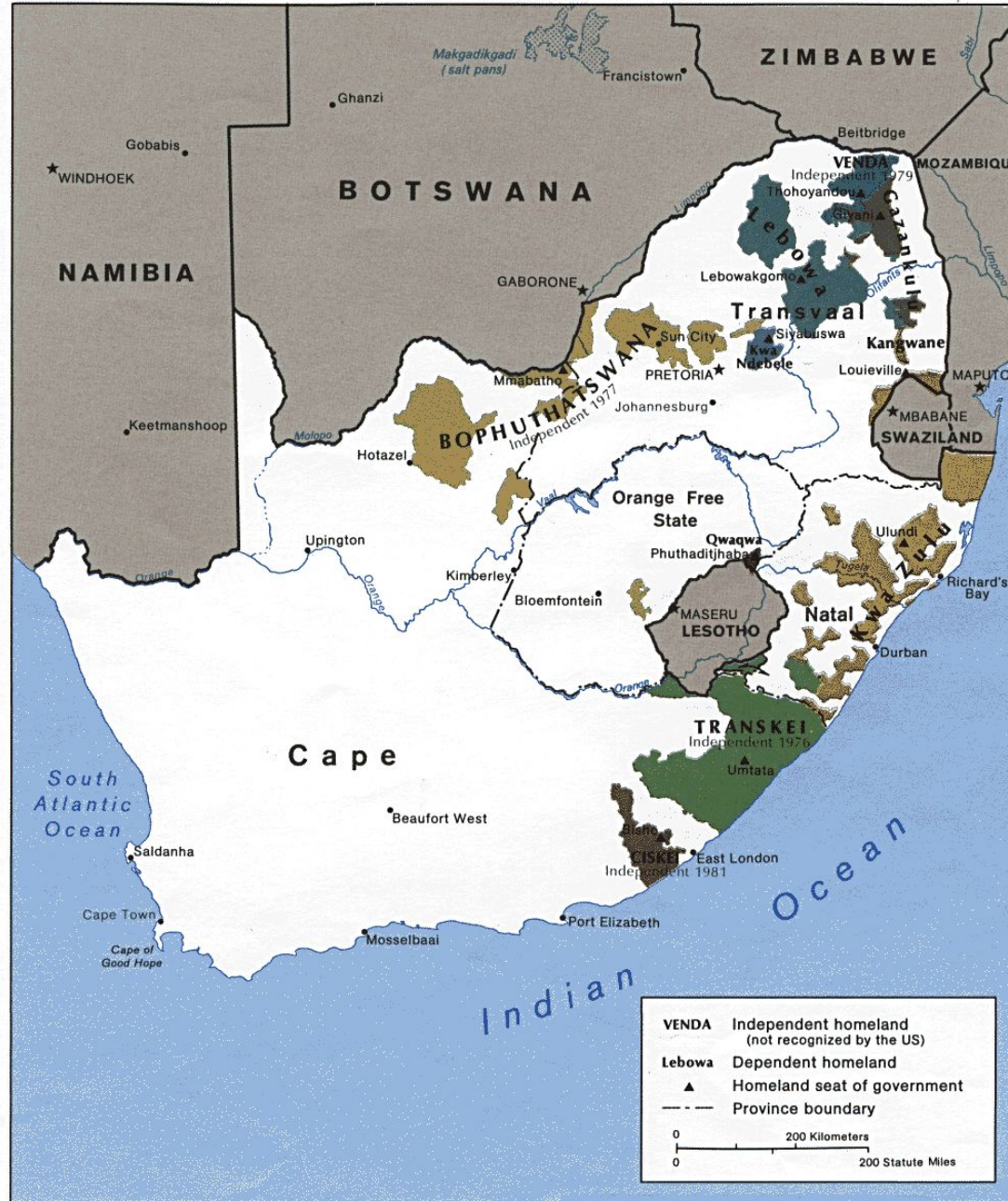









# South Africa: Black Homelands





# HOME LANGUAGE: Afrikaans

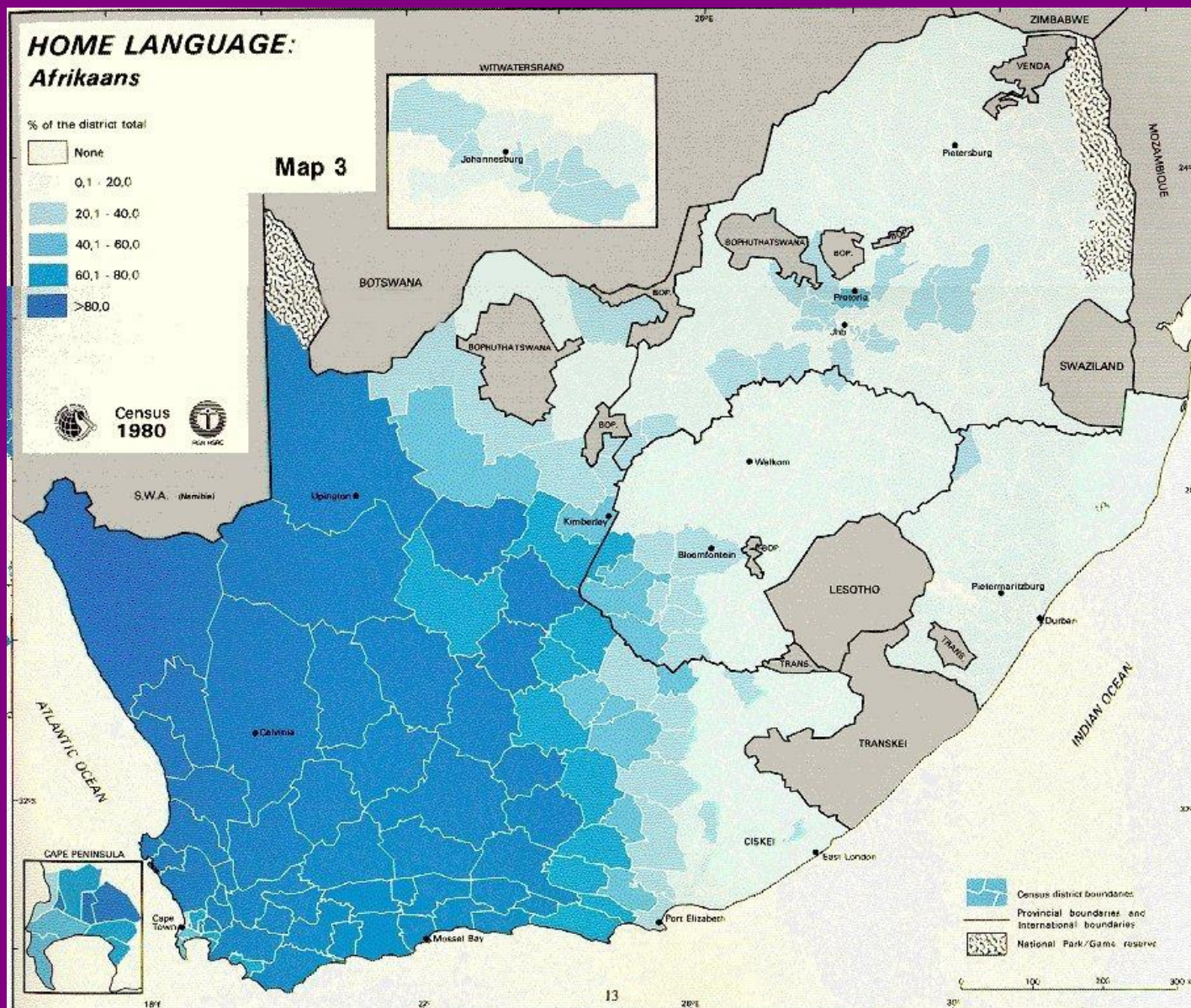
% of the district total



Census  
1980



Map 3











# Republic of South Africa





# SUID-AFRIKA

 Voorgestelde  
Gebied

