



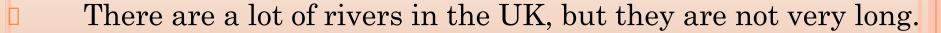
Geographical position

The United Kingdom of Great Britain and Northern Ireland is situated on the British Isles. The British Isles consist of 2 large islands, Great Britain and Ireland, and about 5000 small islands.

The British Isles are separated from the European continent by the North Sea and the English Channel. The western coast of Great Britain is washed by the Atlantic Ocean and the Irish Sea.







The **SEVERN** is the longest river.



The THAMES is the deepest and the most important one.



THE CAPITAL BELLAND IS LONDON







THE CAPITAL OF SCOTLAND IS EDINBURGH



CARDIFF



THE CAPITAL OF NORTHERN IRELAND IS BELFAST



THE CAPITAL OF THE UK











Flags





Scotland

England



The UK



Northern Ireland



Wales

Symbols



the symbol of England is the red rose



the symbol of Scotland is the thistle




the symbol of Wales is the daffodil



The symbol of Nothern Ireland is the shamrock

THE UK IS A CONSTITUTIONAL MONARCHY. IN LOW, THE HEAD OF STATE IS THE QUEEN. IN PRACTICE, THE QUEEN REIGNS, BUT DOES NOT RULE. THE COUNTRY IS RULED BY THE ELECTED GOVERNMENT WITH THE PRIME MINISTER AT THE HEAD.





#