

Географическ

знаки



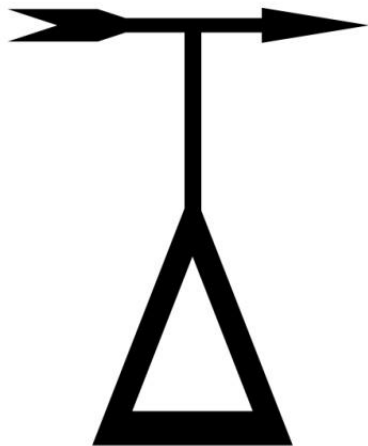
Искусственные сооружения

Юный Спасатель 2018

Республика САХА (Якутия) пос. Хани




Пункт государственной геодезической сети

1





Колодец с журавлём

2



Склады ГСМ


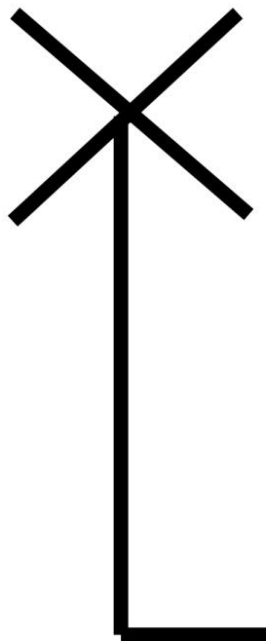
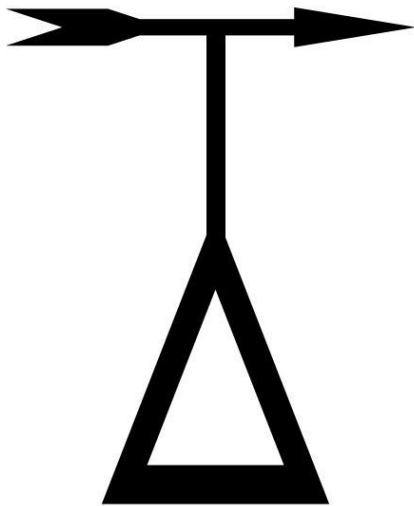
3



Ветряная



мельница

4



Масштабное здание

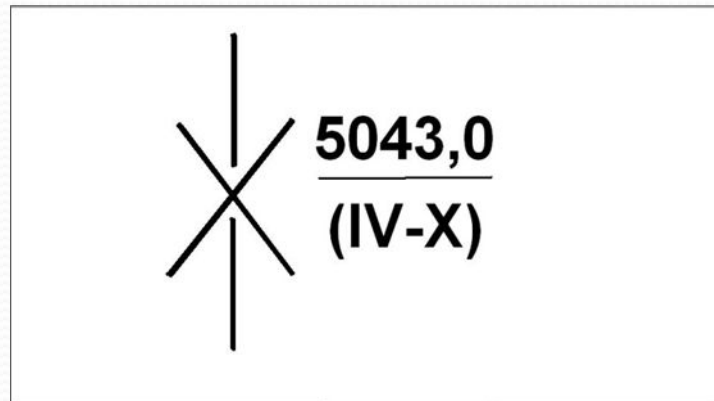
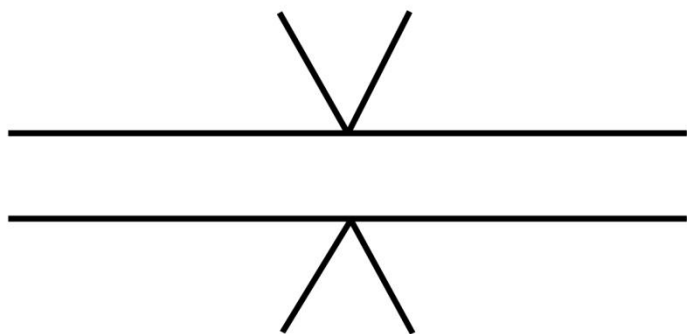
5



ВЫСОТ




И ВРЕМЯ ДЕЙСТВИЯ

6



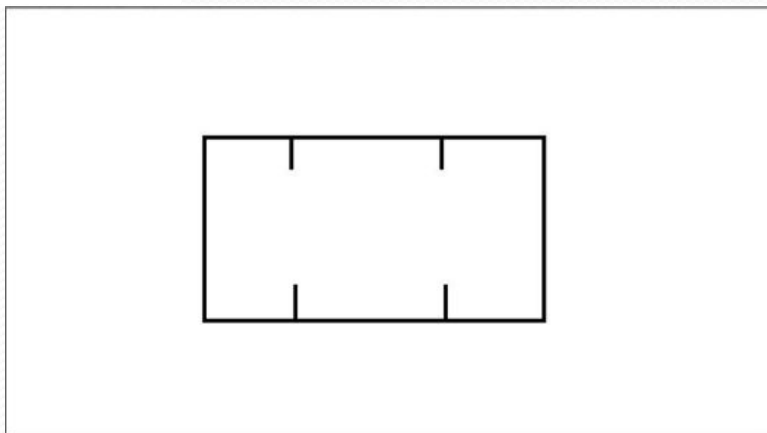
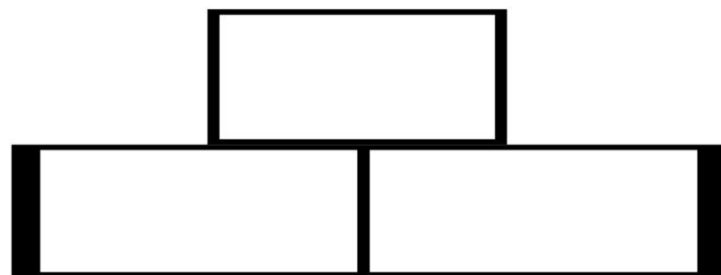
Часовня

7



8


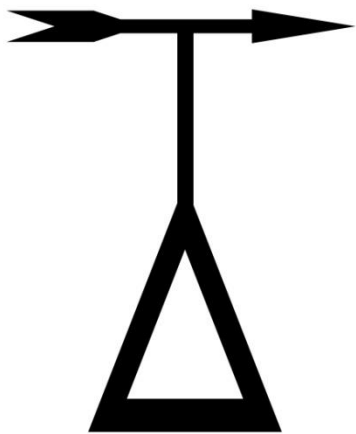
Пасека



Радио-теле

мачты

9





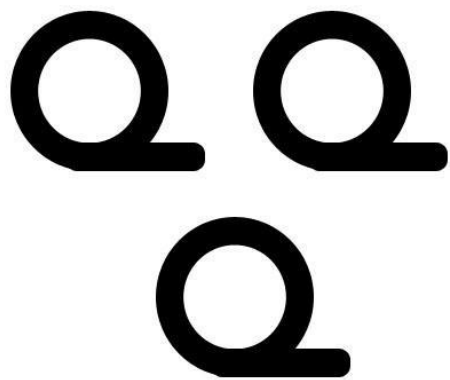
РАСТИТЕЛЬНОСТЬ.

ПРИГОТОВИЛИСЬ?

НАЧАЛИ!

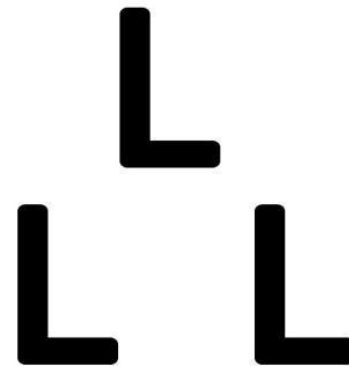

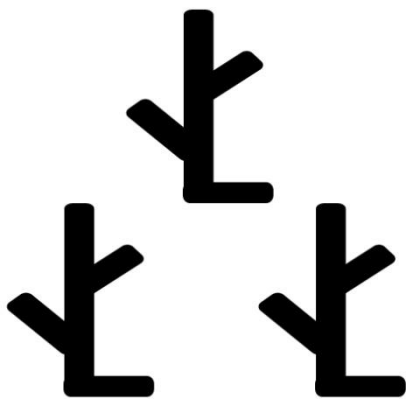
Редколесье

10



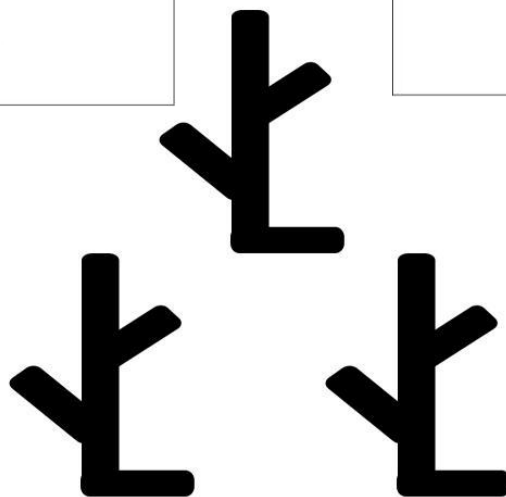

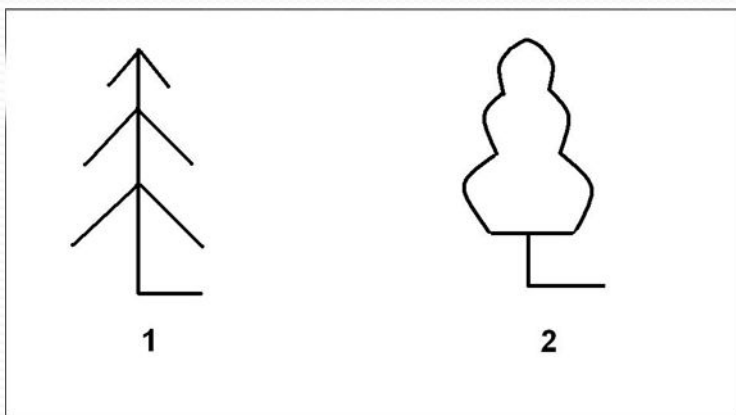
Вырубленный лес

11



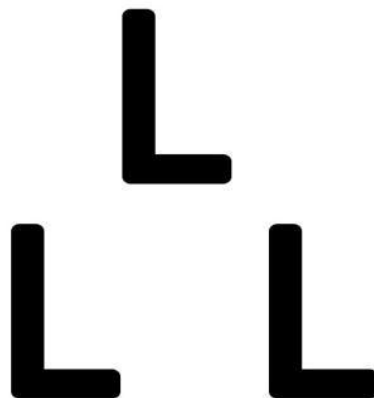

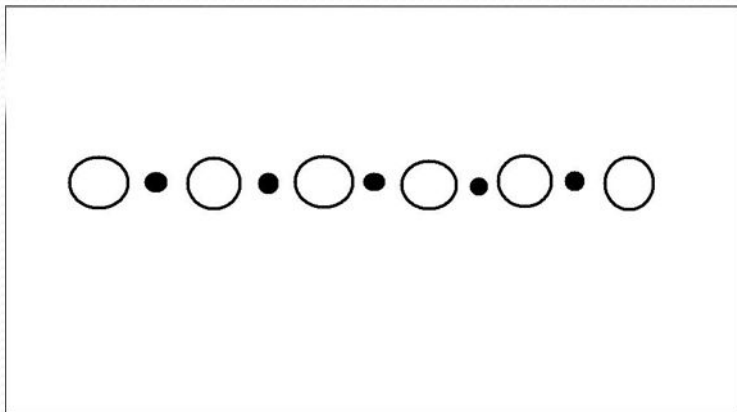
Горелый лес

12



Бурелом

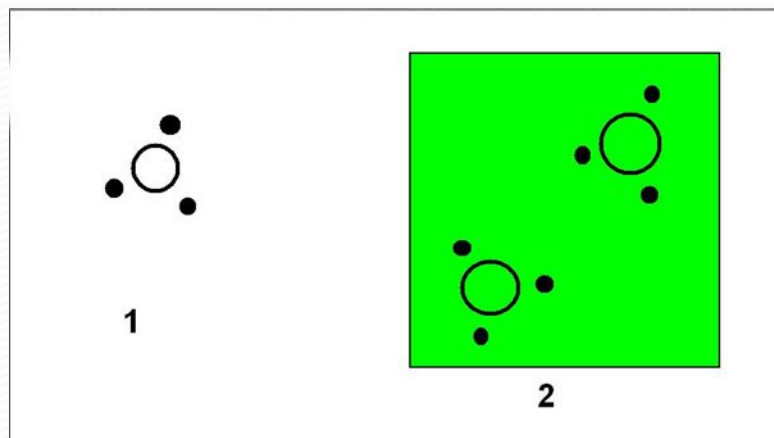
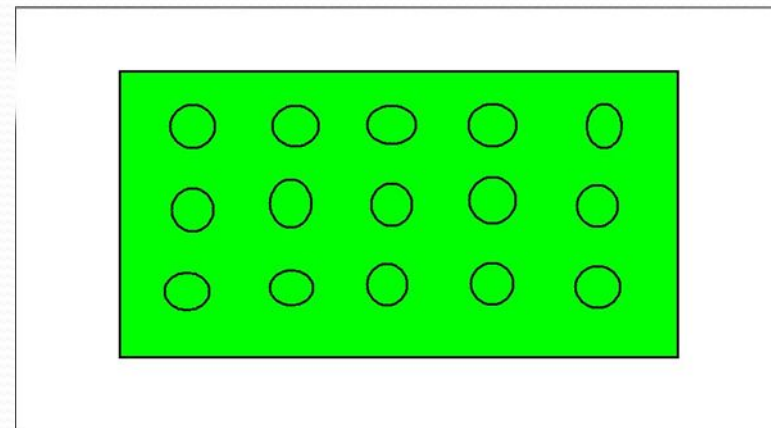
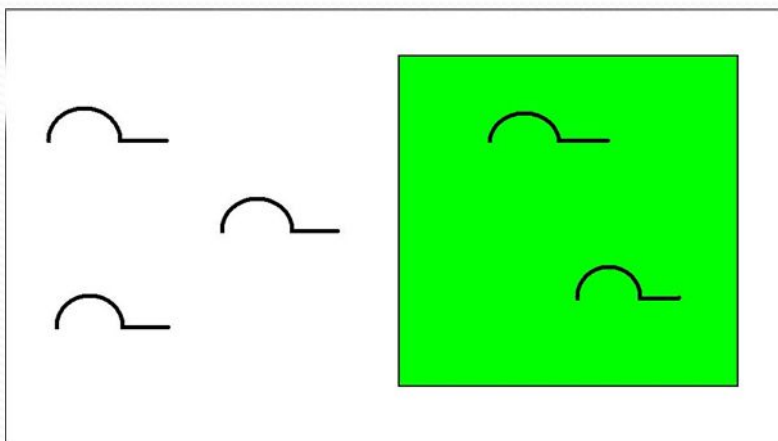
13



КУСТАРНИКИ:

- 1) ОТДЕЛЬНЫЕ КУСТЫ И ГРУППЫ КУСТОВ;
- 2) СПЛОШНЫЕ ЗАРОСЛИ

14



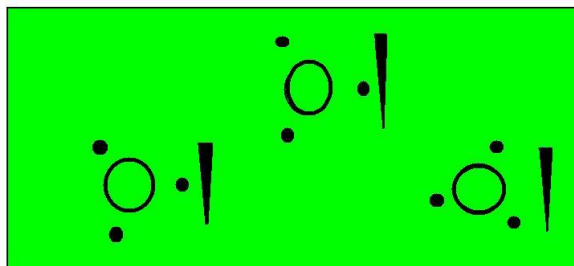
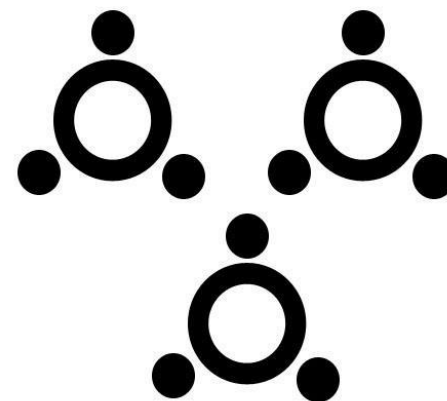
Хвойные леса

15

сосна

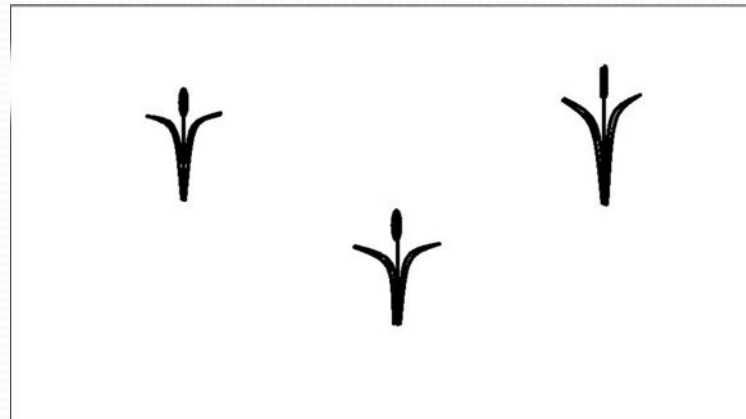

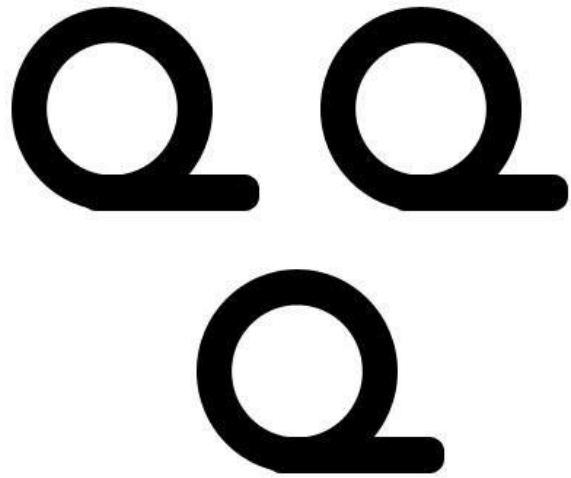


$\frac{25}{0,30} 6$



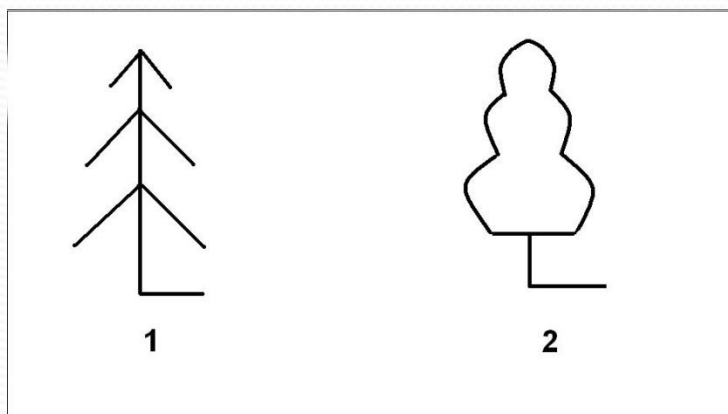
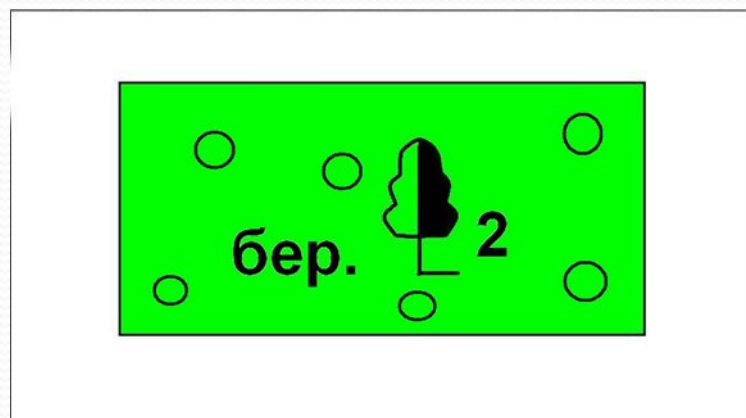
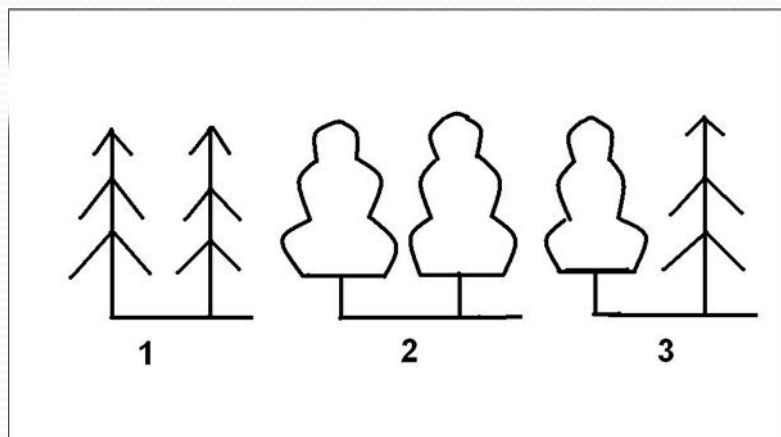
Луг

16



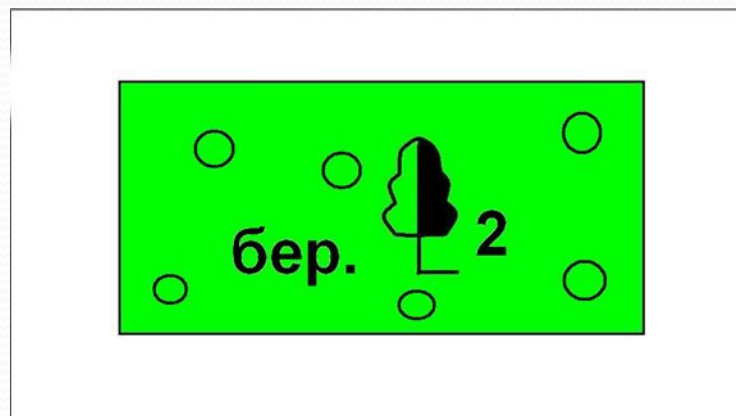
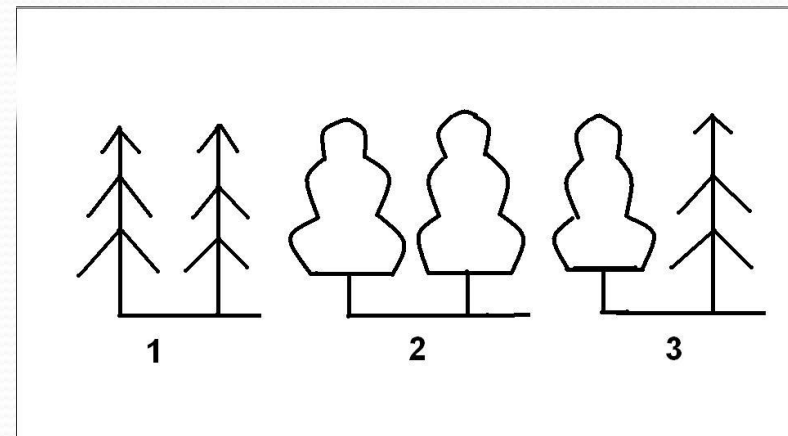
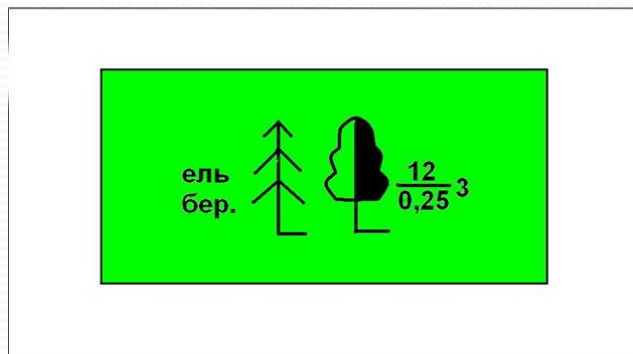
Молодая поросль

17



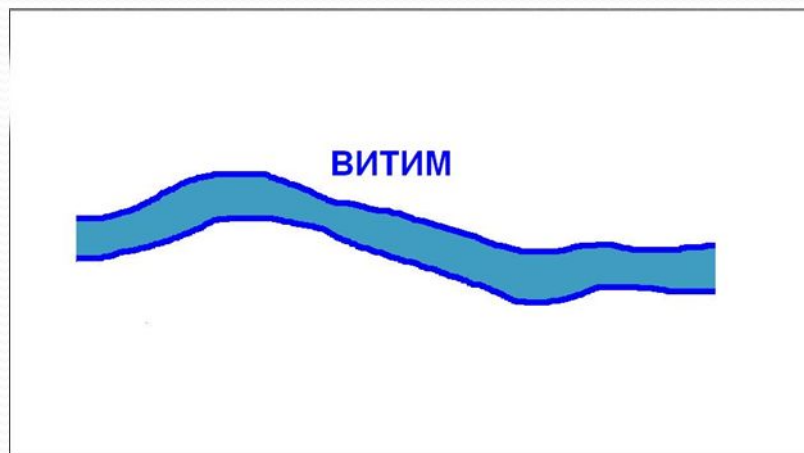
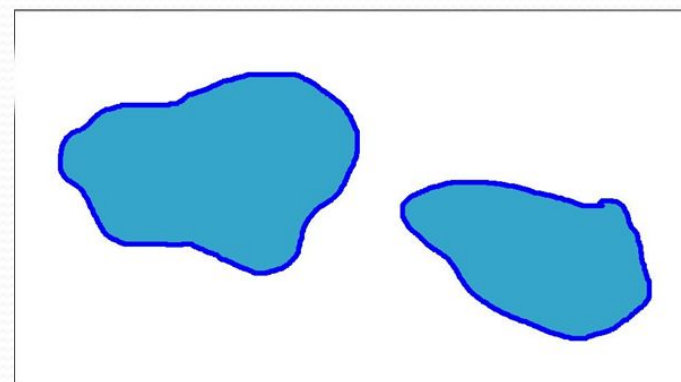

Смешанный лес

18




Несудоходная река

19



**Неточно. Придётся
попытаться снова...**





Удачи на
следующих
этапах!